#### MINUTES OF MEETING OF BOARD OF DIRECTORS OCTOBER 20, 2022

THE STATE OF TEXAS	§
COUNTY OF HARRIS	§
HARRIS COUNTY MUNICIPAL UTILITY DISTRICT NO. 132	§

The Board of Directors (the "Board") of Harris County Municipal Utility District No. 132 (the "District") met in regular session, open to the public, at the Atascocita Waste Water Treatment Plant, 5003 Atascocita Road, Humble, TX 77346, at 3:00 p.m. on October 20, 2022, whereupon the roll was called of the members of the Board, to-wit:

Tim Stine, President
Don House, Vice President
Gregg Mielke, Secretary
Michael Whitaker, Assistant Secretary
Darrell Jamison, Assistant Secretary

All members of the Board were present. Also attending all or parts of the meeting were Mr. Joey Lopez, resident; Mr. Nick Bailey of BGE, Inc. ("BGE"), engineers for the District; Ms. Lina Loaiza of Bob Leared Interests, Tax Assessor and Collector for the District ("Bob Leared"); Ms. Karrie Kay of Myrtle Cruz, Inc. ("MCI"), bookkeepers for the District; Mr. Allen Jenkins of Inframark ("Inframark"), operator of the District's facilities; and Ms. Kathleen Ellison and Ms. Jane Maher of Norton Rose Fulbright US LLP ("NRF"), attorneys for the District.

**Call to Order.** The President called the meeting to order in accordance with notice posted pursuant to law, copies of certificates of posting of which are attached hereto as *Exhibit A*, and the following business was transacted:

- 1. **Public Comments**. There were no public comments.
- 2. **Public Hearing on 2022 Tax Rate.** The President opened the public hearing on the proposed tax rate. There were no public comments. The President closed the hearing.
- 3. **Adopt Order Setting 2022 Tax Rate.** Ms. Ellison presented to and reviewed with the Board an Order Setting Tax Rate and Levying Tax for 2022 (the "Order"), a copy of which is attached hereto as *Exhibit B*. Upon motion by Director House, seconded by Director Mielke, after full discussion and the question being put to the Board, the Board voted unanimously to adopt the Order, thereby levying a tax rate of \$0.076 per \$100 assessed valuation for operation and maintenance purposes.
- 4. **Approve Amended District Information Form.** Ms. Ellison stated that because the District's tax rate has changed, an amended District Information Form to reflect the new rate needs to be approved. The Board reviewed the Amended and Restated District Information Form reflecting the 2022 tax rate, a copy of which is attached hereto as *Exhibit C*.
- Ms. Ellison stated that the language follows the required language in the Texas Water Code.

Upon motion by Director Mielke, seconded by Director House, after full discussion and

the question being put to the Board, the Board voted unanimously to approve the Amended District Information Form and authorize its filing in the Harris County Real Property Records.

5. **Minutes.** Proposed minutes of the special meeting of September 8, 2022, previously distributed to the Board, were presented for approval. Upon motion by Director Mielke, seconded by Director Whitaker, after full discussion and the question being put to the Board, the Board voted unanimously to approve the minutes of the meeting of September 8, 2022, as presented.

Proposed minutes of the regular meeting of September 15, 2022, previously distributed to the Board, were presented for approval. Upon motion by Director House, seconded by Director Jamison, after full discussion and the question being put to the Board, the Board voted unanimously to approve the minutes of the meeting of September 15, 2022, as presented.

6. **Review Tax Assessor and Collector's Report and authorize payment of certain bills.** The President recognized Ms. Loaiza, who reviewed with the Board the Tax Assessor and Collector's Report, a copy of which is attached hereto as *Exhibit D.* She reported that 99.05% of the District's 2021 taxes had been collected to date.

Ms. Loaiza reviewed the Delinquent Tax Report, a copy of which is attached hereto as *Exhibit E*. She noted that the first account listed has been paid.

Upon motion by Director House, seconded by Director Mielke, after full discussion and the question being put to the Board, the Board voted unanimously to approve the Tax Assessor and Collector's Report and to authorize payment of check numbers 1094 through 1105 from the Tax Account to the persons, in the amounts, and for the purposes stated in the report.

7. Review Bookkeeper's Report, authorize payment of bills and approve Investment Report. The President recognized Ms. Kay, who reviewed the Bookkeeper's Report, the Investment Report, and the Deposit Collateral Report, copies of which are attached hereto as *Exhibit F*. Discussion ensued. She stated that she will provide NRF with an updated brokers list for the Investment Policy.

Upon motion by Director House, seconded by Director Mielke, after full discussion and the question being put to the Board, the Board voted unanimously to accept the Bookkeeper's Report and to authorize payment of check numbers 1303 through 1322 from the Operating Account to the persons, in the amounts, for the purposes stated therein.

8. Review Operations Report and authorize District maintenance and termination of delinquent accounts. The President recognized Mr. Jenkins, who reviewed the Operations Report for September 2022, a copy of which is attached as *Exhibit G*. He reported a 91% accountability for the period August 25, 2022 through September 27, 2022.

Discussion ensued regarding the sanitary sewer lines in the vicinity of the strip center containing Italiano's Restaurant off of FM 1960.

Mr. Jenkins reviewed the Executive Summary, the Major Maintenance Summary for September, and the delinquencies. He reported that 91 letters were mailed, 45 delinquent tags were hung, and eleven accounts were disconnected for non-payment.

Upon motion by Director House, seconded by Director Whitaker, after full discussion and

the question being put to the Board, the Board voted unanimously to approve the Operations Report and to approve termination of the delinquent accounts in accordance with the terms of the District's Rate Order.

- 9. Review Engineer's Report, authorize necessary capital projects and authorize capacity commitments. The President recognized Mr. Bailey, who presented to and reviewed with the Board the Engineer's Report, a copy of which is attached hereto as *Exhibit H*.
- Mr. Bailey stated that BGE has completed the 2022 tank inspections and is finishing the evaluation reports.
- Mr. Bailey reported on the Waterline Replacement, Phase 4 project and stated that BGE is almost complete with the topo survey work and is continuing with the design work. He noted that Phase 4 will fill in the remaining areas between the first three phases and will have a similar quantity of line replacement as Phase 3.
- Mr. Bailey discussed the Lift Station No. 1 Site Improvements. He stated that the contractor, C3 Constructors, LLC, continues to work on the project and that BGE is presenting Pay Estimate No. 1 in the amount of \$30,384.90 and Change Order No. 2 in the amount of \$16,810 for Board approval. He noted that Change Order No. 2 includes replacement of existing damaged concrete payement and removal of an additional tree.
- Mr. Bailey discussed the drainage on Kings River Road. He stated that the contractor, Storm Water Solutions, LLC, is substantially complete with the work on the project and that there is no pay estimate this month.
- Mr. Bailey reported on the Drainage Channel Culvert Crossing near Point Hole 2. He stated that BGE has designed a 7'x4' culvert crossing at the existing cart path crossing just east of the Point Hole 2 green. He noted that the new culvert will provide additional drainage capacity at the crossing and will be set at a flowline that will help reduce standing water in the upstream and downstream areas of the channel. He presented an exhibit of the overall drainage layout, a copy of which is attached hereto as *Exhibit I*. Discussion ensued.
- Mr. Bailey reported on the Sanitary Sewer Line at 7903 Pine Green Lane. He stated that BGE continues to work on obtaining final agency approvals on the construction plans. He noted that the purpose of the project is to address multiple sags in the back-of-lot sanitary sewer line, which over time are causing clogs. He stated that the design will include a new, deeper sanitary sewer line in this area that can be installed via trenchless construction, with relatively minor impact on the surface.
- Mr. Bailey discussed the Additional Drainage Areas. He reported on the Drainage Channel Outfall to Atascocita Shores and stated that BGE followed up with the Harris County Precinct 3 staff regarding the Teams meeting BGE had to discuss concerns and possible partnership options for the drainage channel between the bulkhead/weir and the outfall at Atascocita Shores Drive. He noted that Harris County Precinct 3 said they are still reviewing the situation and are discussing it with Harris County Flood Control District.
- Mr. Bailey discussed 20319 Allegro Shores. He stated that the contractor who provided a proposal through Inframark the prior month for replacement of an existing grate inlet with a Type E inlet has now completed the work. He noted that the Type E inlet should be less susceptible to blockage by leaves and debris.

Mr. Bailey reported on Atascocita Joint Operations Board ("AJOB") meeting and stated that a Notice to Proceed was issued effective November 1, 2022, for the WWTP rehabilitation project rebid.

Mr. Bailey presented a report from Stuckey's, a copy of which is attached hereto as *Exhibit J*. He reviewed a proposal for tree removals.

Upon motion by Director Mielke, seconded by Director House, after full discussion and the question being put to the Board, the Board voted unanimously to: (1) approve the Engineer's Report; (2) approve Pay Estimate No. 1 in the amount of \$30,384.90 and Change Order No. 2 in the amount of \$16,810 for the Lift Station No. 1 Site Improvements project; (3) authorize BGE to proceed with the bidding of the Drainage Channel Culvert Crossing near Point Hole 2; and (4) approve the proposal from Stuckey's for tree removals in the amount of \$9,647.53.

10. Authorize advertising for bids for water line replacement project, phase 3. Mr. Bailey reported on the Waterline Replacement, Phase 3 project and stated that BGE has received final approval from all agencies for the project and that BGE is ready to begin advertising it for bids, once authorized by the Board.

Ms. Ellison presented to and reviewed with the Board a redline showing the changes made to the construction contract, a copy of which is attached hereto as *Exhibit K*. She also presented to and reviewed with the Board the Construction Project Checklist, a copy of which is attached hereto as *Exhibit L*. She said the checklist lists the contract terms that are subject to change on a case by case basis and will be decided upon by the Board prior to the bidding of a contract. Discussion ensued and the Board completed the checklist for the Phase 3 project. Ms. Ellison noted that she will coordinate with Mr. Bailey on the bidding package.

Upon motion by Director Mielke, seconded by Director House, after full discussion and the question being put to the Board, the Board voted unanimously to authorize BGE to begin advertising for bids for Waterline Replacement, Phase 3 using the new construction contract with the Construction Project Checklist items inserted.

- 11. Consider FM 1960 Widening issues, including change orders and contractor damages. Mr. Jenkins stated that Inframark received a payment from Webber, Inc., for a portion of the outstanding damages, and that a representative stated that Webber, Inc. is in the process of paying the remaining amount.
- 12. **Discuss and take action in connection with District communications and website.** The President stated that he will revise the summary of the waterline phases provided by BGE and will post it on the website.
- 13. **Accept resignation of director.** Director Jamison informed the Board that he is relocating outside of the District and is resigning as a Director.
- 14. **Appoint and Qualify Director.** Ms. Ellison stated that Mr. Lopez has completed the Statement of Officer, Oath of Office and Affidavit of Director and is qualified to serve as a director. Upon motion by Director House, seconded by Director Mielke, after full discussion and the question being put to the Board, the Board voted unanimously to appoint Mr. Lopez as a Director for the remainder of Director Jamison's term expiring May 2024.

#### 15. **Other director and consultant reports.** There were no further reports.

THERE BEING NO FURTHER BUSINESS TO COME BEFORE THE BOARD, the meeting was adjourned.

\* \*

The above and foregoing minutes were passed and approved by the Board of Directors on November 17, 2022.

President, Board of Directors

ATTEST:

Secretary, Board of Directors

(DISTRICT SEAL)



#### HARRIS COUNTY MUNICIPAL UTILITY DISTRICT NO. 132 NOTICE

In accordance with chapter 551, Texas Government Code and Section 49.063, Texas Water Code, both as amended, take notice that the Board of Directors of Harris County Municipal Utility District No. 132 will meet in regular session, open to the public, at the **Atascocita Waste Water Treatment Plant, 5003 Atascocita Road, Humble, Texas 77346**, at **3:00 p.m.** on Thursday, **October 20, 2022**. At this meeting, the Board will consider the following matters:

- 1. Receive comments from the public (3 minutes maximum per person);
- 2. Public Hearing on 2022 Tax Rate;
- 3. Adopt Order Setting 2022 Tax Rate and Levying Tax;
- 4. Approve Amended District Information Form;
- 5. Approve minutes of meetings of September 8, 2022 and September 15, 2022;
- 6. Approve Tax Assessor and Collector's Report, authorize payment of bills, and transfer of accounts to uncollectible roll;
- 7. Approve Bookkeeper's Report, authorize payment of bills, review investment report and any necessary changes;
- 8. Approve Operations Report, and authorize District maintenance and termination of delinquent accounts;
- 9. Approve Engineer's Report, authorize necessary capital projects, authorize capacity commitments, and discussion and action regarding terms of contract for water line replacement, phase 3;
- 10. Authorize advertising for bids for water line replacement project, phase 3;
- 11. Consider FM 1960 Widening issues, including change orders and contractor damages (Weber);
- 12. Discuss and take action in connection with District communications and website;
- 13. Accept resignation of director;
- 14. Appoint and Qualify Director;
- 15. Other director and consultant reports, and such other matters as may properly come before it.



Exhibit A

If, during the course of the meeting covered by this Notice, the Board should determine that a closed or executive session of the Board should be held or is required in relation to any agenda item included in this Notice, then such closed or executive meeting or session, as authorized by the Texas Open Meetings Act, will be held by the Board at the date, hour, and place given in this Notice concerning any and all subjects for any and all purposes permitted by Sections 551.071-551.084 of the Texas Government Code and the Texas Open Meetings Act, including, but not limited to, Section 551.071 - for the purpose of a private consultation with the Board's attorney on any or all subjects or matters authorized by law.

Persons with disabilities who plan to attend this meeting and would like to request auxiliary aids or services are requested to contact the District's paralegal at (713) 651-5589 at least three business days prior to the meeting so that appropriate arrangements can be made.

# CERTIFICATE OF POSTING NOTICE OF MEETING OF BOARD OF DIRECTORS

THE STATE OF TEXAS
COUNTY OF HARRIS
HARRIS COUNTY MUNICIPAL UTILITY DISTRICT NO. 132

con con con

I hereby certify that on October 19 2022, I posted the Notice of Meeting of the Board of Directors of Harris County Municipal Utility District No. 132, a true copy of which is attached hereto, in a glass enclosed bulletin board located on the grounds of the District's water plant at 8502 Rebawood, Humble, Texas, within said political subdivision, as required by law.

EXECUTED this 19 day of October 2022.

#### **Jane Maher**

**From:** The Texas Network <support@texasnetwork.com>

Sent: Thursday, October 13, 2022 10:29 PM

**To:** Jane Maher; Russell Lambert

**Cc:** Solana Morton

**Subject:** RE: HCMUD No. 132 October Posting

#### **Posted**

https://www.hcmud132.com/meetings/index.html

--

Thank you!

#### **The Texas Network**

281-445-3535 281-445-3535 (Text) 281-973-8299 (Fax)

support@texasnetwork.com https://texasnetwork.com

From: Jane Maher <jane.maher@nortonrosefulbright.com>

**Sent:** Thursday, October 13, 2022 10:41 AM **To:** Russell Lambert <russ@texasnetwork.com>

Cc: The Texas Network <support@texasnetwork.com>; Solana Morton <solana.morton@nortonrosefulbright.com>

Subject: HCMUD No. 132 October Posting

Hi Russ,

Please post the attached agenda to the website and return the COP at your earliest convenience.

Thanks,

Jane Maher | Senior Paralegal Norton Rose Fulbright US LLP 1301 McKinney, Suite 5100, Houston, Texas 77010-3095, United States Tel +1 713 651 5589 | Fax +1 713 651 5246 jane.maher@nortonrosefulbright.com

#### NORTON ROSE FULBRIGHT

Law around the world nortonrosefulbright.com

**CONFIDENTIALITY NOTICE:** This email, including any attachments, is confidential and may be privileged. If you are not the intended recipient please notify the sender immediately, and please delete it; you should not copy it or use it for any purpose or disclose its contents to any other person. Norton Rose Fulbright entities reserve the right to monitor all email communications through their networks.

Norton Rose Fulbright Australia, Norton Rose Fulbright LLP, Norton Rose Fulbright Canada LLP, Norton Rose Fulbright

South Africa Inc and Norton Rose Fulbright US LLP are separate legal entities and all of them are members of Norton Rose Fulbright Verein, a Swiss verein. Norton Rose Fulbright Verein helps coordinate the activities of the members but does not itself provide legal services to clients. Details of each entity, with certain regulatory information, are available at nortonrosefulbright.com.

# CERTIFICATE FOR ORDER SETTING TAX RATE AND LEVYING TAX FOR 2022

THE STATE OF TEXAS COUNTY OF HARRIS	<b>§</b> <b>§</b> <b>§</b>
HARRIS COUNTY MUNICIPAL UTILITY DISTRICT NO. 132	§ §
We, the undersigned officers of the Board of Directors (the 'Utility District No. 132 (the "District") hereby certify as follows:	'Board") of Harris County Municipal
1. The Board convened in regular session, open to the Atascocita Waste Water Treatment Plant, 5003 Atascocita Road, Humbl of the members of the Board, to-wit:	
Tim Stine, President Don House, Vice President Gregg Mielke, Secretary Michael Whitaker, Assistant Secretary Darrell Jamison, Assistant Secreta	•
All members of the Board were present, except Director(s)	, thus constituting a quorum. ch Meeting: A written
ORDER SETTING TAX RATE AT LEVYING TAX FOR 2022	ND
was duly introduced for the consideration of the Board and read in seconded that such Order be adopted; and, after due discussion, such of such Resolution, prevailed and carried by the following votes:	
AYES: NOES:	:
2. A true, full, and correct copy of the aforesaid Order the above and foregoing paragraph is attached to and follows this C recorded in the Board's minutes of such Meeting; the above and for correct excerpt from the Board's minutes of such Meeting pertaining the persons named in the above and foregoing paragraph are the duly	Certificate; such Order has been duly regoing paragraph is a true, full, and g to the adoption of such Resolution;

and members of the Board as indicated therein; each of the officers and members of the Board was duly and sufficiently notified officially and personally, in advance, of the time, place, and purpose of such Meeting, and that such Order would be introduced and considered for adoption at such Meeting and each of such officers and members consented, in advance, to the holding of such Meeting for such purpose; and such Meeting was open to the public, and public notice of the time, place, and purpose of such Meeting was given, all as required by Chapter 551, Texas Government Code, as amended, and Section 49.063, Texas

51549927.1 Exhibit B

Water Code, as amended.

### SIGNED AND SEALED this 20th day of October, 2022.

HARRIS COUNTY MUNICIPAL UTILITY DISTRICT NO. 132

ATTEST:	President, Board of Directors
Secretary, Board of Directors	
(DISTRICT SEAL)	

#### ORDER SETTING TAX RATE AND LEVYING TAX FOR 2022

WHEREAS, the Appraisal Review Board of the Harris County Appraisal District (the "HCAD") has approved the appraisal records of Harris County Municipal Utility District No. 132 (the "District") and the chief appraiser of the HCAD has prepared and certified to the District's tax assessor and collector the District's tax roll for 2022;

WHEREAS, the Board of Directors (the "Board") of the District is authorized to levy and collect a tax for operation and maintenance purposes; and

WHEREAS, all actions required to be taken prior to levying such tax have been taken;

IT IS, THEREFORE, ORDERED BY THE BOARD OF DIRECTORS OF HARRIS COUNTY MUNICIPAL UTILTY DISTRICT NO. 132 THAT:

I.

The Board hereby levies and causes to be assessed upon all taxable property within the District an ad valorem tax for the year 2022 at the rate of \$[0.076] per \$100 assessed valuation for operation and maintenance purposes pursuant to the Texas Property Tax Code.

II.

Taxes shall be due and payable on receipt of the tax bill and shall be paid on or before January 31, 2023 or as otherwise provided by section 31.02 of the Texas Property Tax Code.

III.

The Tax Assessor and Collector for the District is hereby authorized and instructed to proceed to collect the aforesaid tax upon the basis of this Order.

IV.

Pursuant to Section 49.455 of the Texas Water Code, the District has filed an Amended Information Form indicating the most recent rate of District taxes on property located in the District. If such rate is changed by this Order, the District shall file within seven days an amendment to such Information Form indicating that the most recent rate of District taxes on property located in the District is \$[0.076] per \$100 assessed valuation.

V.

The President or the Vice President and Secretary or Assistant Secretary are authorized on behalf of the Board to evidence adoption of this Order and to do any and all things appropriate or necessary to give effect to the intent hereof.

\* \* \*

# AMENDMENT TO AMENDED AND RESTATED DISTRICT INFORMATION FORM

STATE OF TEXAS	8
COUNTY OF HARRIS	8
HARRIS COUNTY MUNICIPAL UTILITY DISTRICT NO. 132	8

The District Information Form for Harris County Municipal Utility District No. 132 is hereby amended by amending Sections 3 and 9 as follows:

- "3. The most recent rate of taxes on property located in the District is [0.076] per 100 of assessed valuation."
- "9. The form of Notice to Purchasers required by Section 49.452 of the Texas Water Code as furnished by a seller to a purchaser of real property in the District, is to read as follows:

#### Notice to Purchaser

The real property, described below, which you are about to purchase is located in Harris County Municipal Utility District No. 132. The district has taxing authority separate from any other taxing authority, and may, subject to voter approval, issue an unlimited amount of bonds and levy an unlimited rate of tax in payment of such bonds. As of this date, the rate of taxes levied by the district on real property located in the district is \$[0.076] on each \$100 of assessed valuation. The total amount of bonds, excluding refunding bonds and any bonds or any portion of bonds issued that are payable solely from revenues received or expected to be received under a contract with a governmental entity, approved by the voters and which have been or may, at this date, be issued is \$23,725,000 plus refunding authorization, and the aggregate initial principal amounts of all bonds issued for one or more of the specified facilities of the district and payable in whole or in part from property taxes is \$23,725,000.

The District is located in whole or in part in the extraterritorial jurisdiction of the City of Houston. By law, a district located in the extraterritorial jurisdiction of a municipality may be annexed without the consent of the district or the voters of the district. When a district is annexed, the district is dissolved.

The purpose of this district is to provide water, sewer, drainage, or flood control facilities and services within the district through the issuance of bonds payable in whole or in part from property taxes. The cost of these utility facilities is not included in the purchase price of your property, and these utility facilities are owned or to be owned by the district. The legal description of the property which you are acquiring is as follows:

·	
Date	Signature of Seller

51549928.1 - 2 -

PURCHASER IS ADVISED THAT THE INFORMATION SHOWN ON THIS FORM IS SUBJECT TO CHANGE BY THE DISTRICT AT ANY TIME. THE DISTRICT ROUTINELY ESTABLISHES TAX RATES DURING THE MONTHS OF SEPTEMBER THROUGH DECEMBER OF EACH YEAR, EFFECTIVE FOR THE YEAR IN WHICH THE TAX RATES ARE APPROVED BY THE DISTRICT. PURCHASER IS ADVISED TO CONTACT THE DISTRICT TO DETERMINE THE STATUS OF ANY CURRENT OR PROPOSED CHANGES TO THE INFORMATION SHOWN ON THIS FORM.

The undersigned purchaser hereby acknowledges receipt of the foregoing notice at or prior to execution of a binding contract for the purchase of the real property described in such notice or at closing of purchase of the real property.

Date	Signature of Purchaser

(Note: Correct district name, tax rate, bond amount, standby fee amount, and legal description are to be placed in the appropriate space. Except for notices included as an addendum or paragraph of a purchase contract, the notice shall be executed by the seller and purchaser, as indicated. If the district does not propose to provide one or more of the specified facilities and services, the appropriate purpose may be eliminated. If the District has not yet levied taxes, a statement of the district's most recent projected rate of debt service tax, if any, is to be placed in the appropriate space. If the district does not have approval from the commission to adopt and impose a standby fee, the second paragraph of the notice may be deleted. For the purposes of the notice form required to be given to the prospective purchaser prior to execution of a binding contract of sale and purchase, a seller and any agent, representative, or person acting on his behalf may modify the notice by substitution of the words "January 1, 20\_\_" for the words "this date" and place the correct calendar year in the appropriate space.)

51549928.1 - 3 -

### This Amendment is dated this October 20, 2022.

### HARRIS COUNTY MUNICIPAL UTILITY DISTRICT NO. 132

	_
Tim Stine, President	
D W W D 11	_
Don House, Vice President	
	_
Gregg Mielke, Secretary	
Michael Whitaker, Assistant Secretar	ry
	_
Darrel Jamison, Assistant Secretary	

51549928.1 - 4 -

THE STATE OF TE	XAS	§									
COUNTY OF HAR	RIS	§									
BEFORE M. DON HOUSE, GRE persons whose name they executed the sai	EGG M es are si	IELK ubscr	E, MICI	HAEL he fore	WHITA going in	KER, strum	AND DA	ARRE know	L JAMIS ledged to	SION o me t	the
GIVEN UN	DER 1 2022.	MY	HAND	AND	SEAL	OF	OFFICE,	this		day	of
(S	EAL)						Notary Pul				

PLEASE RETURN TO: Jane Maher Norton Rose Fulbright US LLP 1301 McKinney, Suite 5100 Houston, Texas 77010-3095

- 5 -51549928.1

## HARRIS COUNTY M.U.D. #132 TAX ASSESSOR/COLLECTOR'S REPORT

9/30/2022

Taxes Receivable: 8/31/2022	\$	56,303.52	
Reserve for Uncollectables	(	33,213.36)	
Adjustments	_	22.27	\$ 23,112.43
Original 2022 Tax Levy	\$	.00	
Adjustments	_	.00	 .00
Total Taxes Receivable			\$ 23,112.43
Prior Years Taxes Collected	\$	428.62	
2022 Taxes Collected ( .0	%) _	.00	 428.62

bob leared interests

2022 Receivables:

Debt Service
Maintenance

11111 Katy Freeway, Suite 725 Phone: (713) 932-9011 Houston, Texas 77079-2197 Fax: (713) 932-1150

	1	Month of 9/2022	Fiscal to Date 6/01/2022 - 9/30/2022
Beginning Cash Balance	\$_	44,707.02	80,614.54
Receipts:			
Current & Prior Years Taxes Penalty & Interest Additional Collection Penalty Stale Dated Checks Funds Pending Certification Refund - due to adjustments Rendition Penalty	_	293.72- 85.73 102.87 103.23 1.56 722.34	4,150.88- 1,007.32 995.69 104.23 1.56 9,828.38
TOTAL RECEIPTS	\$	722.01	7,787.08
Disbursements:			
Atty's Fees, Delq. collection CAD Quarterly Assessment Refund - due to adjustments Transfer to General Fund Tax Assessor/Collector Fee Rendition Penalty CAD Portion Postage/Deliveries Supplies Audit Preparation Records Maintenance Copies Mileage Expense Meeting Attendance Envelopes - May Del Stmts Check Cost Delinquent Report Assistance Positive Pay  TOTAL DISBURSEMENTS	 (\$	986.00 846.53 2,344.76 98.78 250.00 51.81 110.25 25.00 4,713.13)	51.61 1,995.00 9,263.28 25,000.00 9,379.04 5.35 483.05 233.70 250.00 30.00 245.00 199.94 120.00 64.50 110.25 155.00 100.00
TOTAL DISBURSEMENTS	(\$	4,713.13)	( 47,685.72)
CASH BALANCE AT: 9/30/2022	\$	40,715.90	40,715.90

Disbursements for month of October, 2022

Check@	Payee	Description		Amount
1094	PBFCM	Atty's Fees, Delq. collection	\$	905.68
1095	Houston Chronicle	Publications, Legal Notice		850.90
1096	Motamedi Properties Texas LP	Refund - due to adjustments		161.86
1097	Adair Amy L & Robert J II	Refund - due to adjustments		89.65
1098	Kashinski Jason & Michelle	Refund - due to adjustments		28.25
1099	Hill Shelby Lynn	Refund - due to adjustments		46.31
1100	Gentius Narian Kennerly	Refund - due to adjustments		40.61
1101	Miller Justin M & Julianita	Refund - due to adjustments		68.56
1102	Quinones Vincent & Bianca P	Refund - due to adjustments		42.00
1103	Peal Katrina L	Refund - due to adjustments		74.10
1104	Conley Deanna M	Refund - due to adjustments		171.00
1105	Bob Leared	Tax Assessor/Collector Fee	_	3,126.47
TOTAL DIS	BURSEMENTS		\$	5,605.39
Remaining	Cash Balance		\$	35,110.51

AllegianceBank

#### HISTORICAL COLLECTIONS DATA

Year	Collections Month Of 9/2022	Adjustments To Collections 9/2022	Total Tax Collections at 9/30/2022	Total Taxes Receivable at 9/30/2022	Collection Percentage
2021 2021 2021 2019 20118 20116 20115 20112 20110 20008 20005 20005 20005 20009 20009 20009 20009 1999 1999 1998 1998 1998 1998 1998	428.62	392.77-329.57-	551,013.95 566,511.35 559,570.33 531,393.89 566,480.64 567,751.32 577,150.48 596,220.43 592,701.33 698,937.26 987,519.33 1,454,093.59 1,522,906.66 1,474,164.14 1,439,191.03 1,280,418.91 1,774,756.21 2,007,456.15 1,898,821.26 1,765,848.46 1,702,889.94 1,606,559.30 1,508,261.67 1,418,394.68 1,439,047.38 1,404,559.60 1,351,231.35 1,272,691.77 1,190,627.58 1,118,809.31 1,064,724.10 1,010,235.99 1,084,794.90 1,157,367.54 1,084,794.90 1,157,367.54 1,158,289.16 970,629.19	5,289.39 2,473.66 2,572.38 1,128.66 794 635.05 491.64 337.11 328.81 281.88 566.48 862.60 812.42 794.53 619.95 618.59 688.28 164.64 786.24 170.52 176.40 191.10 199.19 202.86 211.83 219.32 223.73 214.91 212.39 211.68 199.63	99.049 99.565 99.542 99.788 99.888 99.915 99.943 99.945 99.9447 99.946 99.957 99.9961 99.9952 99.9961 99.9952 99.9988 99.988 99.9887 99.9887 99.9888 99.9881 99.9883 99.9883 99.9881 99.9881 99.9881 99.9881 99.9881 99.9881 99.9881 99.9881 99.9881 99.9881 99.9881

)

(Percentage of collections same period last year

#### HISTORICAL TAX DATA

Year	Taxable Value	SR/CR	Tax Rate	Adjustments	Reserve for Uncollectibles	Adjusted Levy
2022	693,585,395	00/00				
2021	670,244,948	13 / 13	.083000	76,523.18		556,303.34
2020	646,586,140	25 / 25	.088000	76,662.00	10.62	568,985.01
2019	624,603,203	37 / 37	.090000	71,353.46		562,142.71
2018	591,695,143	48 / 48	.090000	36,152.89	3.24	532,522.55
2017	601,697,478	59 / 59	.094300	21,502.73	122.08	567,278.58
2016	591,708,588	63 / 63	.096100	23,831.22	245.70	568,386.37
2015	564,425,627	73 / 73	.102400	50,423.60	329.61	577,642.12
2014	523,529,946	84 / 84	.114000	68,355.55	266.62	596,557.54
2013	474,682,503	63 / 63	.125000	44,328.86	324.17	593,030.14
2012	451,286,318	56 / 56	.155000	40,300.52	274.77	699,219.14
2011	449,659,888	78 / 78	.220000	131,465.45	1,166.21	988,085.81
2010	434,510,941	01/56	.335000	114,475.12	655.83	1,454,956.19
2009	454,980,097	01/51	.335000	132,656.05	464.49	1,523,719.08
2008	440,463,925	02/67	.335000	165,583.65	595.67	1,474,958.67
2007	411,626,399	01/10	.350000	137,381.75	882.02	1,439,810.98
2006	366,374,335	01/82	.350000	186,042.05	1,273.32	1,281,037.50
2005	386,345,294	01/73	.460000	149,733.52	1,744.16	1,775,444.49
2004	358,713,310	01/39	.560000	196,911.56	1,173.77	2,007,620.79
2003	339,570,610	04/35	.560000	257,924.17	1,987.94	1,899,607.50
2002	304,739,010	07/35	.580000	238,424.45	1,467.17	1,766,018.98
2001	284,211,440	16 / 39	.600000	137,823.36	2,202.30	1,703,066.34
2000	247,644,090	15 / 40	.650000	137,047.67	2,936.99	1,606,750.40
1999	223,008,520	11 / 34	.677500	157,458.98	2,457.95	1,508,460.86
1998	206,110,430	32/32	.690000	111,247.62	3,564.55	1,418,597.54
1997	199,883,920	00/00	.720520	68,339.32	944.39	1,439,259.21
1996	188,360,160	00/00	.746000	99,171.01	387.62	1,404,778.92
L995	177,642,980	00/00	.761000	66,551.99	408.58	1,351,455.08
1994	174,220,060	00/00	.731000	18,255.63	634.49	1,272,906.68
1993	165,026,400	00/00	.722400	1,074.65	1,261.79	1,190,839.97
L992	155,553,340	00/00	.720000	197.21	962.10	1,119,020.99
L991	157,621,010	00/00	.679000	199.63	1,608.93	1,064,923.73
L990	155,659,125	00/00	.650000		1,547.84	1,010,235.99
1989	159,958,894	16 / 16	.650000	498.61-	952.63	1,038,281.57
1988	155,029,730	18 / 18	.700000	620.55-	306.60	1,084,280.96
1987	155,113,920	00/00	.700000	953.33-	49.21	1,084,794.90
1986	165,338,220	00/00	.700000			1,157,367.54
1985	165,469,880	00/00	.700000			1,158,289.16
L984	138,661,313	00/00	.700000			970,629.19

#### TAX RATE COMPONENTS

Year	Debt Service	Debt Service	Maintenance	Maintenance
	Rate	Levy	Rate	Levy
2021 2021 2020 2019 2018 2017 2016 2015 2011 20019 20008 20007 20008 20007 20005 20000 20001 20009 20000 19998 19990 19991 19990 19988 19991 19988 19988 19886 19884	.009100 .009600 .015900 .027500 .030000 .060000 .125000 .240000 .240000 .250000 .360000 .400000 .400000 .637500 .650000 .680000 .680000 .710000 .697000 .699000 .699000 .620000 .670000 .670000 .670000	54,742.67 56,779.47 89,692.46 143,906.44 142,327.23 270,665.49 561,412.37 1,042,356.66 1,091,619.62 1,056,686.79 1,028,436.39 915,026.77 1,389,478.30 1,434,014.82 1,356,862.47 1,217,944.17 1,447,606.39 1,507,873.39 1,419,400.43 1,336,360.02 1,358,319.30 1,336,987.94 1,213,701.75 1,137,430.20 1,072,395.08 1,072,395.08 1,072,395.08 1,072,395.08 1,072,395.08 1,072,395.08 1,072,395.08 1,072,395.08 1,072,395.08 1,072,395.08 1,072,395.08 1,072,395.08 1,072,395.08 1,072,395.08	.083000 .088000 .090000 .090000 .090000 .085200 .086500 .086500 .095000 .095000 .095000 .095000 .100000 .100000 .160000 .160000 .160000 .160000 .180000 .040000 .040000 .040000 .040000 .040000 .040000 .034000 .034000 .032400 .032400 .030000 .030000 .030000 .030000 .030000 .030000 .030000 .030000 .030000 .030000	556,303.34 568,985.01 562,142.71 532,522.55 512,535.91 511,606.90 487,949.66 452,651.10 450,702.91 428,553.65 426,673.44 412,599.53 432,099.46 418,271.88 411,374.59 366.19 573.405.97 542,745.03 548,074.81 255,459.95 98,877.01 89,060.43 82,237.52 80,939.91 67,380.45 59,204.93 53,409.77 46,625.91 47,051.10 46,625.91 47,051.10 46,625.91 47,926.64 46,469.14 46,491.16 49,640.91 41,598.35

#### Notes:

- \$ 722.34 REPORTED AS TAXES COLLECTED ON PREVIOUS REPORTS.
  TRANSFERRED TO REFUND OF ADJUSTMENTS DUE TO CAD
  C/R #25, 13. MULTIPLE ACCOUNTS.
  2020 329.57
  2021 392.77
- \$ 103.23 STALE DATED CHECKS ISSUED 2/22. CHECK #1028 99.81 9900-103-1099 CHECK #1029 3.42 9900-101-6289
- \$ 1.56 APPLIED AS FUNDS PENDING CERTIFICATION. 0407-012-0720

Tax Exemptions:	2022	2021	2020
Homestead	.00000	.20000	.20000
Over 65	0	40,000	40,000
Disabled	0	100,000	100,000

#### Last Bond Premium Paid:

Payee Date of Check Amount McDonald & Wessendorff 12/14/2021 400.00 01/24/2022 - 01/24/2023

Adjustment Summary: 2022

TOTAL

#### HARRIS COUNTY M.U.D. #132 Homestead Payment Plans

		Tax	Last Payment	Last Payment	Balance
Account	no.	<u>Year</u>	Amount	<u>Date</u>	<u>Due</u>
*Total	Count 0				
(I) - BLI	Contract	(A) -	- Delinquent	Attorney	Contract

#### Standard Payment Plans

		Last	Last	
	Tax	Payment	Payment	Balance
Account no.	<u>Year</u>	<u>Amount</u>	<u>Date</u>	<u>Due</u>

\*Total Count 0

### PERDUE, BRANDON, FIELDER, COLLINS & MOTT, L.L.P. HARRIS COUNTY M.U.D. # 132 DELINQUENT TAX REPORT

October 20, 2022

I. Lawsuits have been filed on the following accounts.

	ed on the following accounts.		
Account #	Name	Year	Base Tax
1. 114-375-012-0095	Stephanie D. Rodgers — 8323 Rebawood Dr. Suit filed; a trial is set for 10/27/22.	2019-2021	684.03
2. 2208744	Troy D. Hitt/Crossfit Haste — personal property at 8090 FM 1960 E Suit filed. Judgment was signed on 6/5/2020 and the	2015-2019	438.63
	judgment is final. An abstract of judgment has been filed. A judgment letter was sent to the owner advising that the account needs to be paid but the letter was returned by the post office. The 2020 taxes (base tax of \$83.28) are also delinquent but are not included in the suit because they were not delinquent at the time of judgment.		
3. 114-377-005-0032	Ladamian Rashad Collins — 8630 Summit Pines Dr. We intervened in a suit filed by Harris County; we will monitor the case.	2019-2021	570.09
4. 114-375-024-0006	Joseph B. Stewart — 8318 Rebawood Dr. Suit filed; judgment was signed on 4/25/22 and the judgment is final.	2020-2021	459.05
5. 106-561-000-0012	Harold E. Strohmann — 20414 Sunny Shores Dr. We intervened in a suit filed by Harris County; we will monitor the case.	2021	223.13
6. 2131196	G E S Greystone Energy Service — vehicle account at 8339 Bunker Bend Dr. Suit filed; service is completed. A hearing date will be set shortly.	2018-2021	174.86
7. 106-557-000-0012	Roy Gunter — 8119 12 <sup>th</sup> Fairway Ln Suit filed; service is completed. A hearing date will be set.	2021	171.90
8. 121-265-002-0053	John B. Burns — 18602 Atasca Oaks Dr. Suit filed; a hearing date will be set when the defendants have been served.	2020	162.80
9. 114-377-005-0014	Lewis C. & Debra Fraser — 8723 Pines Place Dr. We intervened in a suit filed by Harris County; we will monitor the case.	2021	130.71
10. 123-019-001-0001	Latonya & Charles Wyatt — 20815 Kings Crown Ct Suit filed; service is completed. A hearing date will be set.	2021	105.82
11. 2208959	Atascocita Family Dentistry — personal property at 7058 FM 1960 E Suit filed; judgment was submitted on 12/2/21 but there has been no ruling. They also owe another client we represent.	2018-2020	89.06
12. 2219313	Touchstone Wireless Inc. — 6440 FM 1960 Suit filed; judgment was signed on 8/11/2020. The judgment is final. They also owe another client we represent.	2015	76.13

II. The following property owners have an over-65 or disability deferral.

Account #	Name	Year	Base Tax
1. 106-550-000-0006	Patricia K. Spadachene — 7727 Hurst Forest Dr.	2005-2020	3,152.87
2. 106-552-000-0005	Nancy L. Rutherford — 19619 Sweetgum Forest Dr.	2003 &	2,327.71
		2006-2011	
		&	
		2013-2014	
		&	
		2016	
		&	
		2020-2021	
3. 114-375-009-0027	Richard Ambrose — 8302 Bunker Bend Dr.	2008-2021	1,938.79
4. 114-377-004-0042	John D. & Zane E. Holloway — 8503 Pines Place Dr.	2015-2021	448.94
5. 106-482-000-0048	Colin & Joyce Henderson — 8303 Amber Cove Dr.	2020-2021	352.58
6. 106-480-000-0009	Raveewan Harrison — 19503 Shady Cove Ln	2021	119.28

III. Other accounts with base tax greater than \$250.

Account #	Name	Year	Base Tax
1. 114-302-003-0014	Golf Villas Association — Common Area Golf Villas of	1991-2021	3,768.60
	Atascocita on Deaton Dr.		
	We are reviewing title work in preparation for suit.		
2. 114-377-005-0023	Gary L. & Phillip J. McManus — 8730 Summit Pines Dr.	2019-2021	434.41
	There has been no response to our recent demand letter;		
	will contact them again. They own the property with no		
	mortgage.		
3. 120-418-001-0005	Rene Montoya — 19619 Fairway Island Dr.	2021	276.09
	There has been no response to our recent demand letter;		
	we are trying to reach the owner.		
4. 2195740	Styles for Less — personal property at 6625 FM 1960 E	2017	128.31

This report covers accounts with base tax greater than \$250 and all accounts in suit, bankruptcy or deferral.

Report frequency: Quarterly Date of last report: July 21, 2022



# Myrtle Cruz, Inc.

3401 Louisiana St, STE 400 .Houston, Tx 77002-9552 . (713)759-1368 . fax 759-1264 . email first\_last@mcruz.com

HARRIS CO. MUD # 132	
Cash Report for Meeting of October 20th, 2022	
GENERAL OPERATING FUND (1620P): PNC/BBVA BANK 4940007577	
Previous cash balance, September 15th, 2022	0.00
TIME DEPOSIT INVESTMENTS:  Lone Star Capital Bank; 12/27/21 due 12/27/22 @.35%  Independent Bank; 1/6/2022 due 1/6/2023 @.10%  Allegiance Bank; 1/08/22 due 1/08/23 @.45%  Wallis State Bank; 3/8/22 due 3/8/23 @.12%  Veritex Bank; 8/20/2022 due 8/20/2023 @3.10%  Bank of Brenham; 9/9/22 due 9/9/23 @2.50%  previous balance 225,000.00  interest earned 340.52	240,000.00 240,841.11 247,297.10 240,600.63 240,000.00 225,340.52
DEMAND DEPOSIT INVESTMENTS: Logic (Texstar); xxxxxx2001	6,117,987.46
previous investments 7,540,883.83 interest 11,182.99 ending investments	7,552,066.82
GENERAL OPERATING FUNDS AVAILABLE October 20th, 2022	\$7,552,066.82

#### HARRIS CO. MUD # 132

Cash	Report	for	Meeting	of	October	20th,	2022	Page :	2
------	--------	-----	---------	----	---------	-------	------	--------	---

#### GENERAL OPERATING FUND (1620R) : CENTRAL BANK 6009166

Provious each halance Sentember 15th 2022	885,758.27
Previous cash balance, September 15th, 2022 plus: 1150: water & sewer revenue	105,164.03
plus: 2161: customer meter deposits	13,717.00
plus: 4202: inspection fees	107,759.63
plus: 4330: penalties & interest-svc accts	5,118.93 1,037.49
plus: 09/20 City of Houston SPA ck 21023242	185,091.56
plus: 09/22 HC151 LS1 share ck 1379plus: 09/22 HC151 LS1 share ck 1381	1,253.24 1,783.05
plus: 09/22 Hc151 Ls1 share ck 1380	1,332.00 6,067.29
Total Deposits :	430,704.22
less: 09/13 dep ret	•
less: 09/15 IRS payroll tax	472.18
less: 09/28 dep ret	595.90 295.95
less: 09/29 dep ret	224.41 40.00
less checks completed at or after last meeting :	
1211 Texas State Comptroller; holding	0.00
6328 reg wtr auth assessm 59,248.10 6328 reg wtr auth assessm 73,267.40	132,515.50
1299 West Harris County Regional Water Authority; Sept billing	126.040.50
1300 Hudeon Engrav: 5acte 8/22_9/21/22	10,750.23
6352 8502 Rebawood 4,181.34	
6352 19441 W Lake Hstn 3,538.84 6352 8502 Rebawood 4,181.34 6352 8411 FM1960 2,862.78 6352 21305 Atasc Pt 35.60 6352 7603 Kings RVr 131.67	
1301 Centerpoint Energy; 5 loc 8/22-9/20/22	187.60
1301 Centerpoint Energy; 5 loc 8/22-9/20/22	
6352 21305 Atascocita 27.72 6352 19441 W Lake Hstn 24.14	
6352 8502 Rebawood 55.16	102 52
1302 Darrell Jamison; spec mtg	103.52
6310 director fees 150.00 6514 payroll taxes 11.48- 6514 payroll taxes 35.00-	
Beginning cash balance, October 20th, 2022	1,044,925.46
less checks to be presented at this meeting: 1303 Tim Stine; 09/15,9/7,9/20 Director fees/exp	415.57
6310 director fees 150.00	413.37
6514 payroll taxes 34.43-	
6310 9/7 mtg 150.00 1304 Don House; 09/15,9/7 Director fees/exp	277.05
6310 director fees 150.00 6514 payroll taxes 22.95-	
6310 9/7 mtg 150.00	277 05
1305 Mike Whitaker; 09/15,9/7 Director fees/exp	277.05
6514 payroll taxes 22.95- 6310 9/07 mtg 150.00	
1306 Gregg Mielke; 09/15,9/7 Director fees/exp	277.05
6514 payroll taxes 22.95-	

#### HARRIS CO. MUD # 132

09/06-09/30	previous cash balance 14 receipts 20 current checks other disbursements ending cash balance		22 12 >
1320 West Harris 1321 Hudson Ene 1322 CenterPoin	s County Regional Water Aurgy; 5 acts t Energy; 5 loc	uthority; bill	
1319 McGinnis Lo	ctors LLC; PayEst 1 LS1 si ochridge LLP; Atasc.1692LL 7395 miscellaneous expens 7395 miscellaneous expens	C inv 260274/261228 3,850.00 825.00	4,675.00
1317 Harris Cou	nty MUD 151; LS4 6/30/22-8 6201 8/31/22 billings 6201 7/31/22 billings 6201 6/30/22 billings	3/31/22 billings 443.82 536.17 676.94	. 1,656.93
1316 Harris Cour	nty MUD 151; LS3 6/30/22 - 6201 8/31/22 billings 6201 7/31/22 billings 5201 6/30/22 billings	635.00 665.81 779.54	. 2,080.35
1314 Stuckey's I	LC; inv 3512/3551 r&m 5335 r&m-general	815.00 7.440.00	. 8,255.00
	5322 9220896 wtrlnrpl3 5322 9220896 wtrlnrpl3 5322 9220897 kingsDrng	1,500.00 5,934.97 8,634.89	
1312 Atascocita	Joint Operations Board; 0 5201 schedule B cost 5201 schedule C cost 220896/7/900/4/1744/5 eng	20,675.91 17,732.07	. 38,407.98
	1235 Lift station #1 1235 r&m Lift stations 1235 r&m Lift stations 1235 r&m sewer 1335 r&m water 1335 r&m water plant 1275 inspections 1324 laboratory expenses 1334 chemicals wp	12,954.62 1,827.03 367.77 6,459.24 46,568.01 17,957.74 2,110.29 690.50 4,102.23 7,986.59	
	332 Lift Stations 332 2880 residen eq 332 825 commerl eq 340 office expenses 335 fuel surcharge	750.00 7,200.00 2,062.50 3,979.54 49.57	
1308 Norton Rose 1309 Myrtle Cruz	Fulbright; inv 949539065 Inc; Sep bookkeeping/exp 333 bookkeeping expenses 340 office expenses LC; inv 84004 Sep 2022 Op 332 WT plants	2,000.00 210.77	. 14,439.12 2,210.77
1307 Darrell Jam	ison; 09/15,9/7 Director 1310 director fees 514 payroll taxes 514 withholding 310 9/7 mtg	fees/exp	. 207.05
	310 9/7 mtg	150.00	

Operating Budget for Fiscal Year Ending 5/31/2023 Comparison as of 10/20/2022 Recap of Revenues and Expenditures

October 20, 2022 report

September 2022

	Se	ptember 2022				4 months							
			<del></del>	Ammunal	4 months Fiscal Year-to-Date								
	1	rent Period		Annual			Variance						
REVENUES	Actual	Budget	Variance	Budget	Actual	Budget	Variance						
Operating Revenue	412,142.23	409,500	2,642	4,957,300	1,764,165.70	1,567,000	197,166						
Water Revenue	51,062.17	65,000	(13,938)	660,000	266,034.88	240,000	26,035						
Sewer Revenue	52,674.36	55,000	(2,326)	660,000	224,687.10	220,000	4,687						
Surface Water Conversion	107,759.63	123,000	(15,240)	1,051,300	503,617.92	419,000	84,618						
Shared LS(#1)	10,435.58	6,500	3,936	78,000	22,576.43	26,000	(3,424)						
Penalty & Interest	5,118.93	6,000	(881)	72,000	26,093.53	24,000	2,094						
Maintenance Taxes	0.00	5,000	(5,000)	520,000	20,000.00	15,000	5,000						
Strategic Partnership Rev	185,091.56	149,000	36,092	1,916,000	701,155.84	623,000	78,156						
Miscellaneous	0.00	0	0	0	0.00	0	0						
Non-Operating Revenue	14,600.48	3,000	11,600	156,000	43,811.29	12,000	31,811						
Taps & Inspections	2,380.00	2,500	(120)	150,000	10,353.47	10,000	353						
Interest Income	12,220.48	500	11,720	6,000	33,457.82	2,000	31,458						
Miscellaneous	0.00	0	0	0	0.00	0	0						
TOTAL REVENUES	426,742.71	412,500	14,243	5,113,300	1,807,976.99	1,579,000	228,977						
			T	Annual I	Figor	l Year-to-Date							
		rent Period	\	Annual			1						
EXPENDITURES	Actual	Budget	Variance	Budget	Actual	Budget	Variance						
Operating	469,199.10	260,870	(208,329)	3,551,667	1,596,221.00	1,211,675	(384,546)						
District Management	2,029.47	800	(1,229)	69,147	5,326.31	8,895	3,569						
District Consultants	39,824.27	29,000	(10,824)	350,000	197,879.71	130,000	(67,880)						
District Operations	427,345.36	231,070	(196,275)	3,132,520	1,393,014.98	1,072,780	(320,235)						
Non-Operating	99,948.55	247,500	147,551	3,099,500	468,059.03	837,000	368,941						
TOTAL EXPENDITURES	569,147.65	508,370	(60,778)	6,651,167	2,064,280.03	2,048,675	(15,605)						
SURPLUS OR (DEFICIT)	(142,404.94)	(95,870)	(46,535)	(1,537,867)	(256,303.04)	(469,675)	213,372						
Net Operating Income	(57,056.87)	148,630	(205,687)	1,405,633	167,944.70	355,325	. (187,380)						
Net Non-Operating Income	(85,348.07)	(244,500)		(2,943,500)	(424,247.74)	(825,000)	400,752						
		0	indicates an unfa	vorable variance									
Beginning Balance	8,426,642.10				8,550,737.56								
Net Surplus or (Deficit)	(142,404.94)				(256,303.04)								
Deposits Received	13,717.00				20,990.00								
Deposits Received Deposits Refunded	0.00				(2,236.00)								
Prior mo corr to wtr rev	0.00				(40,248.36)								
	8,297,954.16			-	8,297,954.16								
Ending Balance	8,297,954.16	0.00	0.00		0,297,954.10								
Cash Report Balance	8,297,954.16		-,-•										
Customer Deposits	214,801.09					745,887.34	OR						
Operating Reserve	2,000,000.00					7,552,066.82							
Capital Projects Reserve	4,000,000.00					8,297,954.16							
•						0,201,004.10							
Debt Service Reserve	0.00												
Net Funds Available	2,083,153.07												

Operating Budget for Fiscal Year Ending 5/31/2023 Comparison as of 10/20/2022 Breakout of Expenditures

		4 months							
	Cu	rrent Period		Annual		Fiscal `	∕ear-to-Dat∈		
	Actual	Budget	Variance	Budget	Actual	Budget	Variance		
EXPENDITURES	7,10,100								
DISTRICT MANAGEMENT	2,029.47	800.00	(1,229)	69,147	5,326.31	8,895	3,569		
Director Fees	1,800.00	900.00	(900)	13,050	4,050.00	4,800	750		
Payroll Tax	229.47	-100.00	(329)	397	516.31	95	(421)		
Election Expense	0.00	0.00	Ò	0	0.00	0	0		
Travel Expenses/Registration	0.00	0.00	0	10,000	760.00	4,000	3,240		
Membership Dues	0.00	0.00	0	700	0.00	0	0		
Insurance & Bonds	0.00	0.00	0	45,000	0.00	0	0		
DISTRICT CONSULTANTS	39,824.27	29,000.00	(10,824)	350,000	197,879.71	130,000	(67,880)		
Legal Fees	14,439.12	6,500.00	(7,939)	78,000	91,249.19	26,000	(65,249)		
Auditing Fees	4,000.00	0.00	(4,000)	18,000	18,500.00	14,000	(4,500)		
Engineering - General	7,455.31	9,000.00	1,545	92,000	31,234.19	36,000	4,766		
Accounting Fees	2,000.00	2,000.00	0	24,000	8,107.50	8,000	(108)		
Operator	11,929.84	11,500.00	(430)	138,000	48,788.83	46,000.00	(2,789)		
Operator Fees - General	11,929.84	11,500.00	(430)	138,000	48,788.83	46,000	(2,789)		
Operator Fees - Special	0.00	0.00	0	0	0.00	0	0		
DISTRICT OPERATIONS	427,345.36	231,070.00	(196,275)	3,132,520	1,393,014.98	1,072,780	(320,235)		
	93,753.23	85,000.00	(8,753)	1,020,000	352,776.81	340,000	(12,777)		
Repairs and Maintenance R&M - Water Plant	17,957.74	15,000.00	(2,958)	180,000	55,636.16	60,000	4,364		
R&M - Water Distribution	54,554.60	40,000.00	(14,555)	480,000	217,093.05	160,000	(57,093)		
R&M - Wastewater Collection	21,240.89	25,000.00	3,759	300,000	80,047.60	100,000	19,952		
R&M - Storm Water Collection	0.00	5,000.00	5,000	60,000	0.00	20,000	20,000		
R&M - General	0.00	0.00	0	0	0.00	0	0		
Atascocita Central Plant	38,407.98	-16,330.00	(54,738)	409.040	156,147.90	99,680	(56,468)		
Purchased Sewer Service "B"	20,675.91	20,676.00	0	248,111	82,703.64	82,704	0		
Purchased Sewer Service "C"	17,732.07	17,994.00	262	215,929	73,444.26	71,976	(1,468)		
Major Repairs / Adjustments	0.00	-55,000.00	(55,000)	-55,000	0.00	(55,000)	(55,000)		
R&M - Shared Lift Stations **	3,737.28	3,100.00	(637)	37,200	12,304.21	12,400	96		
Laboratory Fees	690.50	600.00	(91)	7,200	3,555.01	2,400	(1,155)		
Chemicals	4,102.23	3,500.00	(602)	42,000	28,102.83	14,000	(14,103)		
Permits & Assessments	0.00	0.00	Ó	13,400	0.00	. 0	o		
WHCRWA	258,556.00	133,000.00	(125,556)	1,350,000	716,604.90	515,000	(201,605)		
Utilities	10,937.83	11,700.00	762	124,400	55,232.33	46,800	(8,432)		
Office Expense, Postage	4,230.31	4,000.00	(230)	50,500	18,711.99	16,500	(2,212)		
District Communications	0.00	0.00	o	780	0.00	0	0		
Drainage Channel Maint(Stuckey's)	8,255.00	6,500.00	(1,755)	78,000	44,904.00	26,000	(18,904)		
Miscellaneous	4,675.00	0.00	(4,675)	0	4,675.00	0	(4,675)		
NON-OPERATING	99,948.55	247,500	147,551	3,099,500	468,059	837,000	327,213		
Cost of Taps and Inspections	2,110.29	1,500.00	(610)	58,000	5,373.79	6,000	626		
Major Projects	30,384.90	201,000.00	170,615	2,661,000	333,120.21	681,000	306,152		
Waterline Replacement Ph. 2	0.00	0.00	0	190,000	198,848.44	190,000	(8,848)		
Waterline Replacement Ph. 3	0.00	100,000.00	100,000	2,050,000	0.00	100,000	100,000		
Kings River Drainage Improvements	0.00	10,000.00	10,000	40,000	0.00	40,000	40,000		
San. Swr. Repair (Pine Green Lane)	0.00	30,000.00	30,000	120,000	0.00	90,000	90,000		
Point Hole 2 Drainage Channel Repair	0.00	10,000.00		85,000	0.00	85,000	85,000		
Lift Station No. 1 Driveway	30,384.90	10,000.00	(20,385)	45,000	30,384.90	45,000	14,615		
Lift Station Nos. 2 & 3 Rehab	0.00	0.00		0	103,886.87	0	(103,887)		
Water Plant Rehabilitation	0.00	0.00		0	0.00 0.00	0	0		
FM 1960 Utility Relocation	0.00	0.00 41,000.00		131,000	0.00	131,000	0		
Smart Meters	0.00 0.00	0.00		131,000	0.00	131,000	<i>131,000</i> O		
Point Holes 8 and 9 Drain. Imp Engineering on Major Projects	67,453.36	45,000.00		380,500	129,565.03	150,000	20,435		
Waterline Replacement Ph. 2	0.00	0.00		0	1,500.00	0	(1,500)		
Waterline Replacement Ph. 3	1,500.00	10,000.00		77,500	1,500.00	10,000	8,500		
Waterline Replacement Ph. 4	46,750.00	20,000.00		230,000	70,500.00	70,000	(500)		
Kings River Drainage Improvements	5,934.97	3,000.00		11,000	13,854.67	11,000	(2,855)		
San. Swr. Repair (Pine Green Lane)	0.00	5,000.00		25,000	10,777.01	22,000	11,223		
Point Hole 2 Drainage Channel Repair	4,633.50	2,000.00		17,000	13,516.04	17,000	3,484		
Lift Station No. 1 Driveway	8,634.89	5,000.00		20,000	17,917.31	20,000	2,083		
Lift Station Nos. 2 & 3 Rehab	0.00	0.00		20,000	0.00	20,000	2,009		
Water Plant Rehabilitation	0.00	0.00		0	0.00	0	0		
FM 1960 Utility Relocation	0.00	0.00		Ö	0.00	Ō	0		
Legal-FM 1960 Utility Reloc	0.00	0.00		Ō	0.00	0	0		
TOTAL EXPENDITURES	569,147.65	508,370.00	(60,778)	6,651,167	2,064,280.03	2,048,675	(57,333)		

Cash Report Balance Customer Deposits On File Operating Reserve Capital Projects Reserve Debt Service Reserve Net Funds Available	Beginning Balance SURPLUS OR (DEFICIT) Deposits Received Deposits Refunded TxDOT Reimbursement Prior mo corr to wtr rev Ending Cash Report Balance	Non-Operating Revenue Taps & Inspections Interest Income Miscellaneous TOTAL REVENUES TOTAL EXPENDITURES	Operating Revenue Water Revenue Sewer Revenue Surface Water Conversion Shared Lift Station (#1) Penalty & Interest Maintenance Taxes Strategic Partnership Rev Miscellaneous
8,556,513 213,707 2,000,000 4,000,000 0 2,342,806	8,575,752 <b>20,975</b> 1,310 (1,275) 0 (40,248) 8,556,513	13,280 2,641 10,639 0 406,793 385,818	Actuals June 393,512 38,736 55,530 105,353 0 6,667 0 187,228
8,380,180 213,162 2,000,000 4,000,000 0 2,167,018	8,556,513 (178,821) 2,488 0 0 0 0 8,380,180	3,508 2,925 583.18 0 0 527,386 706,207	Actuals July 523,877 107,207 59,981 155,129 11,529 6,255 20,000 163,777 0
8,426,642 214,801 2,000,000 4,000,000 0 2,211,841	8,380,180 <b>43,948</b> 3,475 (961) 0 0 8,426,642	12,422 2,407 10,015 0 447,056 403,108	Actuals August 434,634 69,030 56,502 135,376 612 8,053 0 165,060 0
8,297,955 214,801 2,000,000 4,000,000 0 2,083,153	8,426,642 (142,405) 13,717 0 0 0 8,297,955	14,600 2,380 12,220 0 0 426,743 569,148	Actuals September 412,142 51,062 52,674 107,760 10,436 5,119 0 185,092
8,297,955 227,085 2,000,000 4,000,000 0 2,070,870	8,297,955 0 0 0 0 0 0 0 0 0 0 0 0	00000	Actuals October 0 0 0 0 0 0 0
8,297,955 227,085 2,000,000 4,000,000 0 2,070,870	8,297,955 0 0 0 0 0 0 0 0 0 0 0 0	0 0 0 0 0	Actuals November 0 0 0 0 0 0 0 0 0
8,297,955 227,085 2,000,000 4,000,000 0 2,070,870	8,297,955 0 0 0 0 0 0 0 0 0 0 0 0	0000	Actuals December 0 0 0 0 0 0 0 0 0 0 0 0 0 0 0 0 0 0 0
8,297,955 227,085 2,000,000 4,000,000 0 2,070,870	8,297,955 0 0 0 0 0 0 0 0 0 0 0	0000	Actuals January 0 0 0 0 0 0 0 0 0 0 0 0 0 0 0 0 0 0 0
8,297,955 227,085 2,000,000 4,000,000 0 2,070,870	8,297,955 0 0 0 0 0 0 0 0 0 0 0	00000	Actuals February 0 0 0 0 0 0 0 0
8,297,955 227,085 2,000,000 4,000,000 0 2,070,870	8,297,955 0 0 0 0 0 0 0 0 0 0 0	00000	Actuals March 0 0 0 0 0 0
8,297,955 227,085 2,000,000 4,000,000 0 2,070,870	8,297,955 0 0 0 0 0 0 0 0 0 0	00 0000	Actuals April 0 0 0 0 0 0 0
8,297,955 227,085 2,000,000 4,000,000 0 2,070,870	8,297,955 0 0 0 0 0 0 0 0 0 0 0 0 0	00000	Forecast May 0 0 0 0 0 0 0 0 0 0 0 0 0 0 0 0 0 0 0
8,297,955 227,085 2,000,000 4,000,000 0 2,070,870	8,575,752 (256,303) 20,990 (2,236) 0 -40,248 8,297,955	43,811 10,353 33,458 1 0 6 1,807,977 2,064,280	Total Actuals 1,764,166 266,035 224,687 503,618 22,576 26,094 20,000 701,156

HARRIS COUNTY M.U.D. # 132
Total Actuals for year end 5/31/2022
Breakout of Expenditures

Miscellaneous*	Drainage Channel Maintenenace	District Communications	Office Expense, Postage	Utilities	WHCRWA	Permits & Assessments	Chemicals	Laboratory Fees	Shared Lift Stations Operations	Major Repairs / Adjustments	Purchased Sewer Service "C"	Purchased Sewer Service "B"	Atascocita Central Plant	R&M - General	R&M - Storm Water Collection	R&M - Wastewater Collection	R&M - Water Distribution	R&M - Water Plant	Repairs and Maintenance	DISTRICT OPERATIONS	Operator Fees - Special	Operator Fees - General	Operator Face Comment	Operator	Accounting Fees	Engineering Fees	Auditing Fees	Legal Fees	DISTRICT CONSULTANTS	Insurance & Bonds	Membership Dues	Travel Expenses/Registration	Election Expense	Payroll Tax	Director Fees	DISTRICT MANAGEMENT	EXPENDITURES	
0	24,174	0	5,432	10,660	129,182	0	3,385	489	0	0	18,287	20,676	38,962	0	0	25,008	58,263	15,176	98,448	310,731	C	13,029	3 6	13 029	2.000	7.818	0	33.759	56,607	0	0	0	0	483	600	1,083	June	Actuals
0	10,175	0	3,859	10,584	170,267	0	15,054	1,597	8,567	0	19,746	20,676	40,422	0	0	18,943	39,818	6,272	65,033	325,557	c	11,000	11,000	11 830	2.070	7.143	14,500	31.707	67,250	0	0	760	0	(104)	900	1,556	July	Actuals
0	2,300	0	5,191	23,051	158,601	0	5,562	779	0	0	17,680	20,676	38,356	0	0	14,856	64,457	16,231	95,543	329,381	c	12,000	1 i	12,000	2.038	8.817	0	11.344	34,198	0	0	0	0	(92)	750	658	August :	Actuals
4,675	8,255		4,230	10,938	258,556	0	4,102	691	3,737	0	17,732	20,676	38,408	0	0	21,241	54,555	17,958	93,753	427,345	c	11,000	11 020	11.930	2.000	7,455	4,000	14,439	39,824	0	0	0	0	229	1,800	2,029	September	Actuals
0	0	. 0	0	0	0	0	0	0	0	0	0	0	0	0	0	0	0	0	0	0	c		<b>&gt;</b> (	0	0	0	0	0	0	0	0	0	.0	0	0	0	October	Actuals
0	0	. 0	0	C	0	. 0	. 0	0		0	0	0	0	0	0	0			, 0	0	c		<b>o</b> (	0	0	0	0	0	0	0	0	0	0	0	0	0	November	Actuals
0	C	o C	. 0	· c	0	c	0	0	o C	. 0	0	0	0	0	0	. 0		· c	0	0	c		<b>.</b>	0	0	0	0	0	0	0	0	0		0	0	0	December	Actuals
0	C	o C	) C		· C		) C	· C	) C		. 0	0	0	0	0	· C	) C	o C		0	c	> 0	<b>o</b>	0	0	0	0	0	0	0	0	0			0	0	January	Actuals
0	c	o c	o C		o C		o C	o C	o c		0	0		c		) C	) C	o c	· c	0	c	> 0	>	0	0	0	0	0	0	0	0	. 0	o C	o C	. 0	0	February	Actuals
0	c	o c	o c	o c	, c	) c	o C	, c	o c	o c	o C	0		· C	o C	o c	o c	o c	o <b>c</b>	0	c	, د	0	0	0	0	0	0	0	0	0	0	o c	) c		o	March	Actuals
0		o c	o C	o c	o c	, c	o c	o c	o c	o c	o C	0	· c		o C	o c	o c	o C	o <b>c</b>	0	c	, د	0	0	0	0	0	0	0	0	0	o 0	o C	) c	o C	0	April `	Actuals
o	, c	o C	o C	s c	<b>,</b> c	s c	o c	s c	s c	0 0	o 0	0	0	. 0	o c	o C	o C	o C	· •	0	c	> '	0	0	0	0	0	0	0	c	0	o c	s C	o C	o C	0	May	Forecast
4,6/5 0	+05,44	44 004	18,712	39,232	716,600	74.00	28,103	ر د در	2 555	3 30 4	/3,444	82,/04	155,148		o	00,040	010,000	247,000	352,111	1,393,015		- T	48.789	4 <b>\$</b> ,789	8,108	31,234	18,500	91,249	197,880	c		/60	300	910	4,050	5,326	Actuals	Total

TOTAL EXPENDITURES	Legal-FM 1960 Utility Reloc	FM 1960 Utility Relocation	Water Plant Rehabilitation	Lift Station Nos. 2 & 3 Rehab	Lift Station No. 1 Driveway	Point Hole 2 Drainage Channel R	San. Swr. Repair (Pine Green Lar	Kings River Drainage Improveme	Waterline Replacement Ph. 4	Waterline Replacement Ph. 3	Waterline Replacement Ph. 2	Engineering on Major Projects	Point Holes 8 and 9 Drain. Imp	Smart Meters	FM 1960 Utility Relocation	Water Plant Rehabilitation	Lift Station Nos. 2 & 3 Rehab	Lift Station No. 1 Driveway	Point Hole 2 Drainage Channel R	San. Swr. Repair (Pine Green Lar	Kings River Drainage Improveme	Waterline Replacement Ph. 3	Waterline Replacement Ph. 2	Major Projects	Cost of Taps and Inspections	NON-OPERATING	EXPENDITURES	
385,818	0	0	0	0	2,521	741	4,278	2,859	0	0	0	10,398	0	0	0	0	0	0	0	0	0	0	5,080	5,080	1,919	17,397	June	Actuals
706,207	0	0	0	0	2,915	6,059	3,418	1,702	0	0	0	14,093	0	0	0	0	103,887	0	0	0	0	0	193,769	297,655	95	311,844	July	Actuals
403,108	0	0	0	0	3,847	2,083	3,081	3,359	23,750	0	1,500	37,620	0	0	0	0	0	0	0	0	0	0	0	0	1,250	38,870	August	Actuals
569,148	0	0	0	0	8,635	4,634	0	5,935	46,750	1,500	0	67,453	0	0	0	0	0	30,385	0	0	0	0	0	30,385	2,110	99,949	September	Actuals
0	0	0	0	0	0	0	0	0	0	0	0	0	0	0	0	0	0	0	0	0	0	0	0	0	0	0	October	Actuals
0	0	0	0	0	0	0	0	0	0	0	0	0	0	0	0	0	0	0	0	0	0	0	0	0	0	0	November	Actuals
0	0	0	. 0	0	0	0	0	0	0	0	0	0	0	0	. 0	0	0	0	0	0	0	0	0	0	0	0	December	Actuals
0	C	0 0	. 0	. 0	0	0	. 0	0	0	. 0	0	0	0	0	. 0	. 0	0		0	0	0	0	c	. 0	0	0	January	Actuals
0	c	o c	) C		· C	0	0	0	C			0	0	C						0	0	C	· c		. 0	0	February	Actuals
0	c	o c	, c	) C	o C	o 0	. 0	0	. 0	0	0	0			o C	o C	o C	o C	) C	· c	0	· C	· c	o c	o C	0	March	Actuals
0	· c	o c	, c	0 0	o C	, o	) c	0		o C	, 0	) C	· c		o C	o c	o c	o c	o c	· c	o C		o c		o C	o	April	Actuals
0		s c	o <b>c</b>	o 0	o C	o e	o C	0		o c	o C	) c	, c	o C	s C	o c	s C	o C	o C	o C	o C	o C	o C		o C	0	May	Forecast
2,064,280		<b>,</b>		o c	11,811	13,516	10,///	13,855	10,500	70,500	1,500	129,565		· c		-	860/	100,000 00,000	30.30			· c	190,040	333,120	333 430	466,039	Actuals	Total

### HC MUD 132 - City of Houston SPA Revenue

2013-2014	\$1,474,848.66
2014-2015	\$1,371,303.15
2015-2016	\$1,662,643.30
2016-2017	\$1,689,937.27
2017-2018	\$1,789,328.31
2018-2019	\$1,744,214.82

2019-2020				2020-2021			
Report date	Chck date	SPA date	<u>Amount</u>	Report date	Chck date	SPA date	<u>Amount</u>
7/18/2019	6/7/19	Mar 2019	152,017.84	7/16/2020	7/10/20	Mar 2020	147,691.11
8/15/2019	7/15/19	Apr 2019	139,490.52	8/20/2020	7/10/20	Apr 2020	122,005.57
9/19/2019	8/8/19	May 2019	138,741.56	9/17/2020	8/7/20	May 2020	148,029.99
10/17/2019	9/16/19	June 2019	161,104.01	10/15/2020	9/10/20	Jun 2020	169,937.67
11/21/2019	10/10/19	July 2019	136,418.68	11/19/2020	10/14/20	Jul 2020	138,251.12
12/19/2019	11/13/19	Aug 2019	133,792.89	12/17/2020	11/6/20	Aug 2020	138,697.72
1/16/2020	12/6/19	Sep 2019	155,461.86	1/21/2021	12/7/20	Sept 2020	164,238.83
2/20/2020	1/13/20	Oct 2019	137,557.60	2/18/2021	1/8/21	Oct 2020	141,481.17
3/19/2020	2/7/20	Nov 2019	149,539.09	3/18/2021	2/5/21	Nov 2020	147,791.40
4/16/2020	3/7/20	Dec 2019	205,115.59	4/15/2021	3/5/21	Dec 2020	205,706.02
5/21/2020	4/14/20	Jan 2020	125,736.55	5/20/2021	4/8/21	Jan 2021	130,554.68
6/18/2020	5/8/20	Feb 2020	113,811.76	6/16/2021	5/7/21	Feb 2021	128,503.35
	Total		\$1,748,787.95		Total		\$1,782,888.63

202	1-2022				2022-2023			
Rep	port date	Chck date	SPA date	<u>Amount</u>	Report date	Chck date	SPA date	<u>Amount</u>
7	7/15/2021	6/8/21	Mar 2021	211,645.44	7/21/2022	6/21/22	Mar 2022	187,227.61
8	3/19/2021	7/12/21	Apr 2021	149,631.07	8/18/2022	7/25/22	Apr 2022	163,776.77
ç	9/16/2021	8/9/21	May 2021	165,594.24	9/15/2022	8/16/22	May 2022	165,059.90
10	0/21/2021	9/9/21	Jun 2021	192,436.73	10/20/2022	9/20/22	Jun 2022	185,091.56
11	1/18/2021	10/11/21	Jul 2021	158,767.15				
12	2/16/2021	11/3/21	Aug 2021	154,121.05				
1	/20/2022	12/9/21	Sept 2021	185,353.35				
2	2/17/2022	1/7/22	Oct 2021	146,207.46				
3	3/17/2022	2/9/22	Nov 2021	169,434.08				
3	3/17/2022	3/8/22	Dec 2021	223,561.46				
4	1/21/2022	4/7/22	Jan 2022	136,107.46				
6	6/16/2022	5/27/22	Feb 2022	140,032.35				
		Total		\$2,032,891.84		Total		\$701,155.84

Total Collected \$15,997,999.77



Water District Bookkeeping

10/20/2022

Billing SEPTEMBER 2022

### HARRIS COUNTY MUNICIPAL UTILITY DISTRICT # 132

PRORATA SHARE OF COSTS FOR 8411 FM 1960 E LIFT STATION #1

Billing for invoices p	aid through cash reports for:	HC #132	HC #151	HC #153	Total	
SEPTEMBER 2022						-
End of Fiscal Year 5	5/31/23	2,058	380	1,292	3,729	Connections
		55.18%	10.18%	34.64%	100.00%	
	<u>UTILITIES</u>					CK#
8/22-9/21/22	Hudson Energy @8411 FM1960E	1,579.68	291.43	991.67	2,862.78	1300
	Hudson Energy @8411 FM1960E	0.00	0.00	0.00	0.00	
8/22-9/20/22	CenterPoint @8411 FM1960E 6989363-4	26.54	4.90	16.66	48.09	1301
	CenterPoint @8411 FM1960E 6989363-4	0.00	0.00	0.00	0.00	
	<u>OPERATIONS</u>					
SEP	Repairs and Maintenance LS1/ST	7,148.36	1,318.78	4,487.48	12,954.62	1311
	Repairs and Maintenance LS1/ST	0.00	0.00	0.00	0.00	
SEP	Mowing LS1 Stuckeys inv	115.88	21.38	72.74	210.00	1314
	LIFT STATION 1 SITE IMPR PROJECT					
thru 9/23/22	BGE Inc - Engineering	4,764.73	879.03	2,991.13	8,634.89	1313
thru 8/19/22	BGE Inc - Engineering	2,122.56	391.59	1,332.47	3,846.62	1282
thru 7/22/22	BGE Inc - Engineering	1,608.34	296.72	1,009.66	2,914.71	1260
thru 6/24/22	BGE Inc - Engineering	1,391.14	256.65	873.31	2,521.09	1223
thru 5/20/22	BGE Inc - Engineering	1,432.73	264.32	899.42	2,596.47	1198
thru 3/25/22	BGE Inc - Engineering	1,141.53	210.60	716.61	2,068.74	1148
thru 2/18/22	BGE Inc - Engineering	148.29	27.36	93.09	268.74	1114
thru 1/21/22	BGE Inc - Engineering	1,228.38	226.62	771.13	2,226.14	1094
PayEst1	C3 Constructors LLC	16,766.39	3,093.18	10,525.33	30,384.90	1318
	CURRENT BALANCE DUE	39,474.55	7,282.55	24,780.69	71,537.79	<b>.</b>
	PRIOR BALANCE DUE		0.00	0.00		
	TOTAL BALANCE DUE		7,282.55	24,780.69		

Please make your check payable to: Harris County MUD #132 c/o Myrtle Cruz, Inc 3401 Louisiana Street Ste 400 Houston, TX 77002-9552


If you have any questions, please don't hesitate to call or email: Karrie Kay, bookkeeper for the district 713-759-1368 x125 karrie kay@mcruz.com

HC MUD 132 TexStar Logic Rate Sheet

LOGIC.ORG							
Report date	Rate	Net.Asset.Value.	<u>Interest</u>	<u>Deposits</u>	<u>Withdrawals</u>	Account Balance	Market Balance
2016 AVG/Total	0.6951	1.000280	\$0.00	\$2,157,027.62	-\$377,981.89	\$1,779,045.73	\$1,779,492.27
2017 AVG/Total	1.1643	1.020593	\$0.00	\$1,544,156.21	\$0.00	\$3,323,201.94	\$3,908,750.12
2018 AVG/Total	2.0575	1.275583	\$0.00	\$2,303,394.52	\$0.00	\$5,626,596.46	\$7,314,575.40
2019 AVG/Total	2.3387	1.150061	\$0.00	\$1,149,687.06	\$1,546,381.64	\$8,322,665.16	\$8,323,214.46
2020 AVG/Total	0.7475	1.000779	\$0.00	\$569,625.62	-\$2,524,678.87	\$6,367,611.91	\$6,369,719.59
2021 AVG/Total	0.0570	1.000075	\$0.00	\$3,883.21	-\$1,260,000.00	\$5,111,495.12	\$5,111,878.48
Current Year							
1/31/2022	0.0875	0.999688	\$341.14	\$460,720.00	\$0.00	\$5,572,556.26	\$5,570,817.62
2/28/2022	0.1080	0.999131	\$406.84	\$190,000.00	-\$225,000.00	\$5,537,963.10	\$5,533,150.61
3/31/2022	0.2493	0.999587	\$469.84	\$25,000.00	\$0.00	\$5,563,432.94	\$5,561,135.24
4/30/2022	0.4195	0.999481	\$1,183.01	\$10,000.00	\$0.00	\$5,574,615.95	\$5,571,722.72
5/31/2022	0.8113	0.999515	\$1,920.16	\$0.00	\$0.00	\$5,576,536.11	\$5,573,831.49
6/30/2022	1.1797	0.999335	\$9,253.35	\$242,653.94	\$0.00	\$5,828,443.40	\$5,824,567.49
7/31/2022	1.6538	0.999566	\$0.00	\$20,000.00	\$0.00	\$5,848,443.40	\$5,845,905.18
8/31/2022	2.1619	0.999736	\$8,094.63	\$250,606.96	\$0.00	\$6,107,144.99	\$6,105,532.70
9/30/2022	2.4756	0.999660	\$10,842.47	\$0.00	\$0.00	\$6,117,987.46	\$6,115,907.34

# INVESTMENT REPORT, AUTHORIZATION AND REVIEW

		Cruz, Inc	Bookkeeper (Myrtle Cruz, Inc.		(please sign & date) : 10/20/21	aining Date	Investment Officer Mary Jarmon - Recent PFIA Training Date: 10/20/21	Investment Officer Mary Jarmon - Re	Signatures. Myrtle Cruz, Inc. linvest.xls version 2.4
		ges	for its review and to make any changes anagement of District funds.	Board for its review and to make a	This report and the District's Investment Policy are submitted to the Board thereto as determined by the Board to be necessary and prudent for the m	tment Policy d to be neces	the District's Inves rmined by the Boar	This report and thereto as dete	Review.
				Act.	in the District's Investment Policy and the Public Funds Investment Act	and the Public	Investment Policy a	in the District's	
12-			the investment strategy expressed		The investments (reported on above) for the Period are in compliance with	ve) for the Pe	s (reported on abo	The investment	Compliance Statement.
36	wam:	7,555,080.34	236,182.99	1,181.59	7,316,103.47	365	7,541,224.35	1.9529%	total investments
183		1,437,092.88	225,340.52	1,181.59	1,210,570.77	365	1,434,079.36	1.0228%	
1/8/2023	1/8/2022	248,129.44	0.00	112.81	248,016.63	365	247,297.10	0.45%	OA Allegiance Bank
1/6/2023	1/6/2022	241,020.53	0.00	22.38	240,998.15	365	240,841.11	0.10%	OA Independent Bank
12/27/2022	12/27/2021	240,642.36	0.00	71.62	240,570.74	365	240,000.00	0.35%	OA Lone Star Capital Bank
3/8/2023	3/8/2022	240,764.37	0.00	23.73	240,740.64	365	240,600.63	0.12%	OA Wallis State Bank
9/9/2023	9/9/2022	225,680.07	225,340.52	339.55	0.00	365	225,340.52	2.50%	OA Bank of Brenham
8/20/2023	8/20/2022	240,856.11	0.00	611.51	240,244.60	365	240,000.00	3.10%	OA Veritex Bank
Maturity	Purchase	for Period	(Withdrawals)	this period	for Period	Days	Value		fund
Date of	Date of	Ending Value	Deposits or	Interest accrued	Begin Value	Term in	Purchase		Certificates of Deposits
6,115,907.34		6,117,987.46	10,842.47	0.00	6,105,532.70		6,107,144.99	2.1619%	- 1
6,115,907.34	0.999660	6,117,987.46	10,842.47	0.00	6,105,532.70	0.99974	6,107,144.99	2.1619%	OP Logic (TexStar)
Market	N.A.V.	Book	(Withdrawals)		Market	N.A.V.	Book -		fund
riod	Ending Value for Period	Ending	Deposits or	Gain (Loss) to	Period	Beginning Value for Period	Beginnii	Rate	Investment Pools
	9/30/2022	to	9/1/2022	n	Prepared for the reporting period ("Period") from	eporting pe	repared for the r		Harris County MUD #132 AAAm
									Report for
			EVIEW	KIZATION AND KEVIEW	INVESTMENT REPORT, AUTHORIZA	ESIMENI	Z		



Effective Date: 09/30/2022

Accounts Through: 10/02/2022 7:00 PM

Forecasting Through:

ICS Accounts Through: 10/02/2022 7:00 PM

### HARRIS CO MUD 132

Tax ID: 746246462

FHLB Pledge Code: 20158

1st Consultant: MCI

2nd Consultant:

	amono
<b>DEPO</b>	2112

DEPOSIT	Fun				Totovant	Total	Current Month Average	Prior Month Average	ICS Acct No	ICS Balance
Acct No	Тур	e	Class	Balance	Interest	IULAI	Average	121 V. 18-		
Demand I 6009166	PF/C DDA	KG \	65	\$199,752.96		\$199,752.96	\$181,418.45	\$184,418.14	776009166	\$1,269,892.06
	0601	202	l			07.00.752.0/	\$181,418.45	\$184,418.14		\$1,269,892.06
Subtotal De	mand	Dep	osits	\$199,752.96	\$0.00	\$199,752.96	2101,410.43	41,1201.		
Total Dep	nosits			\$199,752.96	\$0,00	\$199,752.96	\$181,418.45	\$184,418.14		\$1,269,892.06
SECURI							75.4	Units	Mark	et
SECORG	LIEU					mar a casa	Date Pledged	Pledged		
Safekeep	ing	Age	ency	CUSIP	Pool No. LOC114321	Maturity 11/21/2022	08/19/2022	140,000	\$140,000	0.00
CH		LOC		10014321	LOCITABLE	11/2//2022		140,000	\$140,000	0.00
Total Sec	curiti	es P	ledged							
DEPOSI Subtotal				AL CALCULA	Account Ba	lances 9,752.96	FDIC In:	199,752.96	Collate	eral Required \$0.00
Subtotal	l Timi	e/Su	os/MM	A:		\$0.00		\$0.00		\$0.00 \$0.00
Subtotal	i Ron	d Fi	and Der	osits:		\$0.00	_	\$0.00		00.04
Suptota	1 2011			OTALS:	\$19	9,752.96	\$	199,752.96		\$0.00
	At 10 At 10	0 %	Depo	AL POSITION	N Collateral \$0.00 \$0.00	Securities \$1 \$1	Pledged 40,000.00 40,000.00	Excess (	Collateral \$140,000.00 \$140,000.00	% Pledged





Harris County MUD 132
Operations Report for the month of
September
10/20/2022

Allen Jenkins Senior Account Manager

### **Executive Summary**

### **Previous Meeting Action Item Status**

Item	Location	Description	Status

### **Current Items Requiring Board Approval**

Request	Location	Description	Est. Cost

### **Compliance Summary**

- Water Distribution -- Monthly Bacteriological Samples were taken throughout the district. All came back compliant (no coliform found; no E. coli found).
- Current Annual Avg. CL2 Res. = 2.16 Mg/l
- Wastewater Collection compliant

### **Operations Summary:**

- Potable Water Production
- Total water Billed for the month 33,285,000
- Total water Pumped for the month 36,928,000
- Accountability 91%
- Potable Water Distribution
- Repaired 4 water line leaks throughout the district
- Performed 1 Level & Sod throughout the district
- Performed the six-month PM at WP # 1 and 2
- Repaired the Gate at WP # 1

- Replaced the solenoid valve on the air compressor at WP # 1
- Sanitary Sewer Collection
- Ordered degreaser for sewer lines throughout the district
- Cleaned LS # 1 wet well
- Repaired sewer stack at 18926 Atasca Oaks
- Builder Services / Inspection
- Customer Care
- Delinquent letters mailed 91 on 9/2
- Delinquent Tags Hung 45 on 9/21
- Disconnects for non-Payment 11 on 9/27
- There are no accounts for Consideration to write offs this month.
- There are no accounts for Consideration to send to Collections this month.

### OPERATIONS REPORT H.C.M.U.D. NO. 132 FOR THE MONTH OF September 2022



OPERATIONS EXPENSES:			September 2022	4 MONTHS YTD
BASIC OPERATIONS			\$11,512.50	\$46,955.50
POSTAGE, MAILING, COPIES, ETC.			4,029.11	17,418.90
WATER TAPS NO.	0 RESIDENTIAL, 0	COMMERCIAL	0.00	0.00
SEWER TAPS NO.	0 RESIDENTIAL, 0	COMMERCIAL	0.00	50.00
WATER PLANT MAINTENANCE			22,059.97	83,738.99
WATER LINE MAINTENANCE			55,245.10	222,109.07
SEWER LINE MAINTENANCE/DRAIN	IAGE DITCH		8,569.52	28,400.16
TEMPORARY METER			0.00	0.00
BUILDER LOT INSPECTION			0.00	0.00
LIFT STATION MAINTENANCE			14,781.65	55,395.23
ADMINISTRATIVE			367.77	1,668.09
CREDIT MEMO			0.00	0.00
TOTAL AMOUNT INVOICED			\$116,565.62	\$455,735.94
MAINTENANCE COSTS FOR LIFT ST	TATION NUMBER 1	1	\$12,954.62	\$43,740.09
DIW DED DAMAGEG	OUDDENT	00 00 DAVO	00 00 DAVO	0)/ED 00 D)/
BUILDER DAMAGES	CURRENT	30-60 DAYS	60-90 DAYS	OVER 90 DY
A-1 NDT OILFIELD SERVICES	\$0.00	\$0.00	\$0.00	\$4,139.37
AMERICAN UTILITY COMPANY	\$0.00 \$0.00	\$0.00 \$0.00	\$3,593.23	\$0.00
OSCAR GUZMAN	\$0.00 \$0.00	\$0.00 \$0.00	\$0.00	\$1,793.02
STANLEY UTILITY CORP	\$0.00 \$0.00	\$0.00 \$0.00	\$0.00 \$0.00	\$5,647.95
STANLET GITETT CORP	\$0.00 \$0.00	\$0.00 \$0.00	\$0.00 \$3,220.51	\$3,647.95 \$13,457.00
TETRA TECH	\$103.28	\$0.00 \$0.00	\$5,220.51 \$5,607.32	\$13,457.00
WEBBER LLC	\$4,643.53	\$0.00 \$0.00	\$5,607.32 \$0.00	\$0.00 \$18,361.79
WEBBER LLC	φ4,043.33	φ0.00	φ0.00	\$10,301.79
TAP ACTIVITES				
WATER TAP FEES	2 RESIDENTIAL, 0	COMMERCIAL	\$3,000.00	\$3,000.00
SEWER TAP FEES	2 RESIDENTIAL, 0		300.00	\$300.00
OTHER FEES/TEMP MTR	2 RESIDENTIAL, 0		230.00	\$1,100.00
ASSESSMENT FEES/BUILDER DEPO			2,000.00	\$2,000.00
ENDING NUMBER OF WATER CONN		ENTIAL	,	1744
ENDING NUMBER OF WATER CON				209
ENDING NUMBER OF SEWER CONI	NECTIONS			1860
WATER BILL RECEIVABLES				
30 DAY				\$24,032.20
60 DAY				23,078.89
90 DAY				8,020.39
OO DAT				0,020.39

### **WATER PLANT OPERATIONS:**

	BEGINNING	ENDING	GALLONS	GALLONS
TOTAL WATER PUMPED	8/25/2022	9/27/2022	36,928,000	156,786,000
AMOUNT FLUSHED & WATER BREA	KS & 151 Interconr	nect	326,250	6,378,250
AMOUNT BILLED			33,285,000	143,475,000
ESTIMATED INTERCONNECTION US	SAGE THIS PERIO	D FROM 152	0	0
PERCENT BILLED VS. PUMPED (INC	CLUDES INTERCO	NN)	91.02%	95.58%
GALLONS COMMERCIAL, APARTME	NTS, IRRIGATION		11,393,000	46,338,000
GALLONS RESIDENTAIL			21,892,000	102,460,000

### HARRIS COUNTY MUNICIPAL UTILITY DISTRICT NO. 132 MAJOR MAINTENANCE SUMMARY September 2022



### **LIFT STATION MAINTENANCE**

1. Cleaned Lift Station 1 on August 25, 2022 per preventative maintenance schedule.

Cost: \$9,986.65



### SEWER LINE MAINTENANCE

1. Ordered degreaser for the sewer mains on September 26, 2022.

Cost: \$1,348.71

2. Exposed, removed and replaced the wye at 18926 Atasca Oaks on August 26, 2022. Backfilled and cleaned the area.

Cost: \$3,670.97



### WATER LINE MAINTENANCE

1. Exposed and repaired broken water main at 8602 FM 1960 East on August 5, 2022. Backfilled and cleaned the area.

Cost: \$8,048.30

2. Leveled the area and replaced the sod at 8406 Atascocita Lake Way on August 30, 2022 after repairs.

Cost: \$3,702.59

3. Cut and removed a section of concrete at 8411 FM 1960 East and removed and abandoned 2" service line after setting shoring box on September 2, 2022.

Cost: \$4,258.01

4. Exposed the hydrant weep hole and boot at 21010 Kings River Point on September 19, 2022. Opened and flushed the hydrant in an attempt to stop the leak. Will need hydrant crew to repair.

Cost: \$3,230.46

5. Exposed, removed and replaced the leaking service line at 19615 Hurst Wood on September 26, 2022. Backfilled and cleaned the area.

Cost: \$2,430.09

6. Exposed, removed, and replaced the leaking service line at 8009 FM 1960 on September 23, 2022.

Cost: \$4,202.40



### **WATER PLANT MAINTENANCE**

1. Performed six-month preventative maintenance at Water Plant 1 on September 21, 2022.

Cost: \$1,815.14

2. Performed six-month preventative maintenance at Water Plant 2 on September 12, 2022.

Cost: \$1,480.94

3. Repaired the gate and fence at Water Plant 1 on September 15, 2022.

Cost: \$3,003.00

4. Investigated the air compressor at Water Plant 1 for HPT 2 and found the solenoid valve was stuck open. Removed and replaced solenoid valve on September 30, 2022.

Cost: \$1,693.16



### **ADMINISTRATIVE MAINTENANCE**

1. There are no major maintenance items to report this month.



### TX DOT Repairs

1. Exposed and prepared the 16 and 8" water main along FM 1960 to remove the tee on August 17, 2022.

Cost: \$5,440.75

2. Assisted crew in cut and caping of tee along FM 1960 on August 17, 2022.

Cost: \$2,545.84

### HARRIS COUNTY MUNICIPAL UTILITY DISTRICT NO. 132 HISTORICAL MAJOR MAINTENANCE SUMMARY Sep-22

	WATER PLANT #1	
REPAIR DATE	DESCRIPTION	COST
Jan-15	INSTALLED SECURITY SYSTEM	\$1.680.1
Feb-15	REPAIR LEAK ON PO4 PUMP	\$685.3
	REPLACED BP3 OVERLOAD RELAY REPLACED MERCOID SWITCH	\$740.7 \$975.8
	REPLACED MERCOID SWITCH REPLACED AIR LINE	\$975.8
Jun-15	INSTALLED WELL LOANER MOTOR	\$1,320,2
Nov-15	REPAIRED WELL 1	\$53,468.6
Oct-15	WASHED AND CLEANED HPT	\$1,007.2
Feb-16	INSTALLED WIRELESS PHONE SERVICE WIRED IN BOOSTER PUMP 1	\$741.0 \$549.8
Jun-16	INSTALLED ALTITUDE GAUGE	\$591.7
.lun-16	REPLACED 12" CHECK VALVE	\$3,424.1
Aug-16	INSTALL AUTO DIALER LOANER	\$942.3
Sep-16	CLEAN GST 1	\$15,892.5
Sep-16	REPAIRED ATS ANNUAL WELL TEST	\$4,949.3 \$550.0
Jan-17	REPAIRED AUTO DIALER	\$1,615.3
Jan-17	REPLACED SOIL AND SEED	\$1,354.6
Feb-17	REMOVED MANWAY	\$546.8
Mar-17	CLEANED THE GST AND HPT	\$2,254.5
Apr-17	REPAIRED BLEACH TANK DISPLAY	\$727.5 \$1.504.7
Apr-17	CONNECTED AIR COMPRESSOR TO HPT REMOVED MANWAY	\$1,504.7 \$559.5
	REPAIRED BLEACH LINE	\$667.1
	CLEANED THE GST	\$4,770.4
Oct-17	REINSTALLED MANWAY	\$769.9
	CLEANED GST AND HPT	\$6,234.4
Aug-17	REPLACED BP CONTACTS & WP2	\$6,923.5
Nov-17	REMOVED MANWAY	\$671.6
Oct-17	CLEANED THE GST REPLACED WELL MOTOR	\$1,782.7 \$42.445.7
Sep-17	REMOVED MANWAY	\$42,445.7 \$559.8
Dec-17	CLEANED GST 1, HPT 1 AND 3	\$3,054.3
Feb-18	CLEANED WELL CONTACT	\$908.2
Apr-18	REPAIRED HOA BP3	\$624.8
Apr-18	REINSTALLED MANWAY	\$873.7
	REPLACED GASKET, REINSTALLED MANWAY	\$1,357.9
	REPLACED BATTERIES	\$585.4
May-18	REINSTALLED MANWAY REPLACED MANWAY GASKET	\$891.8 \$858.3
lun-18	REMOVED MANWAY GASKET	\$836.6
	CLEANED GST 2	\$5.101.7
	REINSTALLED MANWAY	\$582.6
Aug-18	REPLACED AIR CONDITIONER	\$1,117.2
Aug-18	REPLACED AIR COMPRESSOR BELT	\$2,257.2
Aug-18	REPLACED BP2 PACKING	\$647.6
Nov-18	REPAIRED LEAKING AIR RELEASE VALVE REPLACED SOFT START	\$613.6 \$10,621.0
	REPLACED AIR RELEASE VALVE	\$579.3
Jan-19	REPAIRED WELL MOTOR	\$29,801.2
	REPLACED HOA SWITCH	\$877.3
Jun-19	REPLACED BLEACH PUMP	\$2,400.0
Jun-19	REPLACED AC PRESSURE SWITCH	\$1,031.9
	INSTALLED BACKUP BLEACH PUMP	\$2,400.0
Aug-19	REPLACED SOIL FROM BLEACH LEAK	\$2,453.9
Oct-19	ADJUST A/C BELT	\$732.3
Oct-19	CALIBRATE PLC REPLACE A/C BELT	\$2,878.7 \$1,274.3
Oct-19	WELL TESTING	\$1,210.0
Mar-20	REPLACED GENERATOR BATTERIES	\$1,147.0
May-20	REPLACED BP4MOTOR	\$17,385.5
May-20	REPAIRED GENERATOR EXHAUST	\$3,755.3
May-20	PURCHASED BLEACH PUMP ROLLER	\$1,949.2
	SEALED WELL BASE	\$617.1
	REPAIRED BULK HEAD BYPASSED CONTROLS AND ADJUSTED SOFT START	\$508.8 \$1,923.8
Mar-21	REPAIR LANSCAPE/SPRINKLER	\$2,725,6
May-21	REPLACED HPT 3 PROBE ENCLOSURE	\$2,725.8 \$1,263.7
Sep-21	REPLACED A/C PRESSURE SWITCH	\$1,014.2
Oct-21	REPLACED WELL TIMER	\$1,652.0
Oct-21	REPLACED HPT1 AIR LINE	\$1,344.5
Nov-21	REPLACED JACKET HEATER INSTALL TEMP AIR LINE TO HPT2	\$1,918.1 \$1,004.1
May-22	WELL TESTING	\$1,430.0
May-22	WELL TESTING PRESSURE WASH AND CLEAN	\$3,244.1
		\$1,218.2
Aug-22	REPLACED BLEACH TANK METER REPAIRED THE GATE	\$1,660.0 \$3,003.0
Sep-22 Sep-22	REPAIRED THE GATE REPLACED THE A/C SOLENOID VALVE	\$3,003.0
	TOTAL	\$288,538.1
REPAIR	LIFT STATION #1	
DATE	DESCRIPTION	COST

DESCRIPTI SECURITY SYSTIFT PRESSURE THE PRESSURE SYSTEM TO SCREEN ON START START OOSTER PUMP SELL MOTOR START OOSTER OOSTER OOSTER START OOSTER OOSTER OOSTER OOSTER OOSTER OOSTER OOSTER OOSTER	EM SWITCH 4 GST 2 GONNECTION: 2 BREAKER  MOTOR 1 SFER SWITCH OK 3 DOTOR 3 DOTOR 3 DOTOR 3 ST TRANSFER T AND 2 ST AND 3 S	4	COST  \$1,321: \$7123 \$523 \$523 \$523 \$523 \$523 \$5230 \$5333 \$4,364 \$815,53 \$4,199 \$510,603 \$5533 \$55,696 \$5967,51 \$1,196 \$5,607 \$5,77 \$
IFT PRESSURE INT SCREEN ON TSCREEN ON WELL PHASE CI ON WELL PHASE CI ON WELL PHASE CI ON STEP IN WELL PHASE CI ON STEP IN WELL METER IN WELL M	SWITCH (SST 2 ONNECTIONS) 2 BREAKER  MOTOR 1 SSFER SWITCH (CK CK C	4	\$716. \$523. \$566. \$1.287. \$5.977. \$5.977. \$23.02. \$23.02. \$38. \$4.364. \$815. \$4.199. \$18.063. \$1.039. \$550. \$577. \$1.196. \$3.631. \$5.696. \$3.631. \$5.596. \$577. \$71.6. \$1.742. \$4.493. \$4.242. \$4.490. \$4.4790.
IFT PRESSURE INT SCREEN ON TSCREEN ON WELL PHASE CI ON WELL PHASE CI ON WELL PHASE CI ON STEP IN WELL PHASE CI ON STEP IN WELL METER IN WELL M	SWITCH (SST 2 ONNECTIONS) 2 BREAKER  MOTOR 1 SSFER SWITCH (CK CK C	4	\$716. \$523. \$566. \$1.287. \$5.977. \$5.977. \$23.02. \$23.02. \$38. \$4.364. \$815. \$4.199. \$18.063. \$1.039. \$550. \$577. \$1.196. \$3.631. \$5.696. \$3.631. \$5.596. \$577. \$71.6. \$1.742. \$4.493. \$4.242. \$4.490. \$4.4790.
WELL PHASE CI. STARTE PLUMP MANUAL MA	ONNECTION:  2 BREAKER  MOTOR 1  SFER SWITCH  CK  DTOR 3  OTOR 3  R TRANSFER  1 AND 2  MANUAY GST  ST  BREAKER  BREAKER  ER  L'IGHT POLE  SFORMER  2 SUPPORTS	4	\$566. \$1.287, \$5.977 \$2.302 \$23.02 \$23.02 \$23.03 \$4.384 \$815. \$4.199 \$510.03 \$517. \$514.93 \$55.696. \$967. \$1.196. \$3.631. \$3.331. \$3.395. \$577. \$716. \$1,742. \$846. \$4.790.
START PUMP MEDICAL	22 BREAKER  MOTOR 1  ISFER SWITCH  CK  DTOR 3  OTOR 3  OTOR 3  OTOR 3  ANNWAY GST  SST  RING  BREAKER  ER  LIGHT POLE  UIGHT POLE  SFORMER  3 STAPTER  O SUPPORTS	4	\$1.287. \$5.977. \$3.2,302. \$5.38. \$4.364. \$815. \$4.199. \$18.063. \$1.003. \$5.500. \$5.77. \$1.493. \$5.500. \$615. \$3.631. \$5.590. \$615. \$7.762. \$1.196. \$3.3631. \$5.590. \$615. \$7.762. \$3.493. \$4.232. \$4.790. \$4.232.
OOSTER PUMP VELL MOTOR ANWAY  LE LI METER	MOTOR 1 SFER SWITCH CK  DTOR 3 OTOR 3 OTOR 3  A TRANSFER 1 AND 2  MANUWAY GST SST ENG BREAKER ER LUGHT POLE USFORMER 3 STATRER S SUPPORTS		\$5,977. \$12,302 \$23,302 \$32,302 \$4,364 \$4,564 \$4,109 \$18,063 \$1,039 \$550 \$517. \$1,196 \$3,3631 \$3,3631 \$3,3631 \$3,3631 \$3,395 \$577. \$71,64 \$4,790 \$4,232
VIELL MOTOR AWMAY FILL METER GOSTER PLUMP ENERATOR TRAN VIELLO METER VIELLO METER STEEP PLUMP MA DI WIRED BP MA PHOTOR SI DI PMOTOR SI DI STEEP SI D	MOTOR 1 SFER SWITCH CK  DTOR 3 OTOR 3 OTOR 3  A TRANSFER 1 AND 2  MANUWAY GST SST ENG BREAKER ER LUGHT POLE USFORMER 3 STATRER S SUPPORTS		\$22.302 \$538 \$4.364 \$81.56 \$4.199 \$18.063. \$1.009 \$550. \$577. \$1.196. \$3.631. \$5.599. \$615. \$1.103. \$3.935. \$1.742. \$1
ANWAY LELL METER LLL METER LL TEST LL TE	SFER SWITCH CK CK DOTOR 3 DOTOR 3 DOTOR 3 R TRANSFER 1 AND 2 MANWAY GST SST RING BREAKER ER (JUGHT POLE 3 STARTER 3 STARTER 3 STARTER 3 STARTER 3 STARTER		\$538. \$4,884. \$815. \$4,199. \$18,063. \$1,039. \$550. \$517. \$1,438. \$3,631. \$559. \$517. \$1,198. \$3,631. \$559. \$517. \$716. \$1,742. \$846. \$4,790. \$4,232.
IELL METER IT LINE TO THE TO T	SFER SWITCH CK CK DOTOR 3 DOTOR 3 DOTOR 3 R TRANSFER 1 AND 2 MANWAY GST SST RING BREAKER ER (JUGHT POLE 3 STARTER 3 STARTER 3 STARTER 3 STARTER 3 STARTER		\$4,364. \$815. \$4,199. \$18,063. \$1,039. \$550. \$577. \$1,493. \$5,696. \$967. \$1,196. \$3,631. \$599. \$509. \$615. \$1,103. \$3,995. \$776. \$1,103. \$4,790. \$4,790.
TO DOSTER PUMP PUMP INTERNATOR TRANSPERSOR TO THE TOTAL TRANSPERSOR TO	SFER SWITCH CK CK DOTOR 3 DOTOR 3 DOTOR 3 R TRANSFER 1 AND 2 MANWAY GST SST RING BREAKER ER (JUGHT POLE 3 STARTER 3 STARTER 3 STARTER 3 STARTER 3 STARTER		\$815. \$4.199 \$18,063. \$1,039. \$550. \$517. \$1,493. \$5,696. \$3,631. \$5,99. \$599. \$599. \$510. \$3,995. \$777. \$716. \$4,742. \$846. \$4,780. \$4,232.
NERATOR TRAN. VERLOAD BLO. LI TEST VERLOAD BLO. LI TEST SISTER PUMP MC ID WIRED BP MP MOTOR 3 IPT PROBES MOTOR 3 IPT PROBES MOTOR 1 D BP MOTOR 1 D B	SFER SWITCH CK CK DOTOR 3 DOTOR 3 DOTOR 3 R TRANSFER 1 AND 2 MANWAY GST SST RING BREAKER ER (JUGHT POLE 3 STARTER 3 STARTER 3 STARTER 3 STARTER 3 STARTER		\$18,063. \$1,039. \$550. \$517. \$1,493. \$5,696. \$967. \$1,196. \$3,831. \$559. \$615. \$1,103. \$3,935. \$471. \$1,472. \$1,479. \$4,242.
IVERLOAD BLOIL LTEST LITEST STER PUMP M. LO WIRED BP MOTOR 3 PT PROBES MOTOR TO THE MOTOR 1 DO THE MOTOR 3 DO THE MOTOR 1 DO T	CK DTOR 3 OTOR 3 OTOR 3 R TRANSFER 1 AND 2 MANWAY GST SST SING BREAKER ER / LIGHT POLE SSFORMER 3 STARTER 3 SUPPORTS		\$1,039, \$550. \$517. \$1,493. \$5,696. \$967. \$1,196. \$3,631. \$559. \$509. \$1103. \$3,995. \$577. \$716. \$1,742. \$846. \$4,790.
LLTEST STEEP PUMP MG STEEP PUMP MG STEEP PUMP MG STEEP PUMP MG MT STEEP MG	DTOR 3 DTOR 3 DTOR 3 R TRANSFER 1 AND 2 MANWAY GST SST RING BREAKER ER LIGHT POLE SSFORMER 3 STARTER 0 SUPPORTS		\$550. \$517. \$1,493. \$5,696. \$967. \$1,196. \$3,631. \$559. \$615. \$1,103. \$3,995. \$77. \$716. \$1,742. \$846. \$4,790.
ISTER PUMP MG ID WIRED BP IMOTOR 3 IPT PROBES IMOTOR 1 IPT PROBES IMOTOR 1 ID GENERATOR ID GENERATOR ID REMINALY INDICEASED	OTOR 3  R TRANSFER 1 AND 2  MANWAY GST GST RING BREAKER ER 1 LIGHT POLE SFORMER 2 STARTER O SUPPORTS		\$517. \$1,493. \$5,696. \$967. \$1,196. \$3,631. \$559. \$615. \$1,103. \$3,995. \$577. \$716. \$1,742. \$846. \$4,790. \$4,232.
ID WIRED BP MP PMOTOR 3 IPT PROBES MOTOR 3 IPT PROBES MOTOR 1 D BP MOT	OTOR 3  R TRANSFER 1 AND 2  MANWAY GST GST RING BREAKER ER 1 LIGHT POLE SFORMER 2 STARTER O SUPPORTS		\$1,493. \$5,696. \$967. \$1,196. \$3,631. \$559. \$509. \$615. \$1,103. \$3,995. \$77. \$716. \$1,742. \$846. \$4,790.
P MOTOR 3 IPIT PROBES MOTOR D BP MOTOR 1 ED GENERATOR UNATER PLATOR UNATER PLATOR UN REINSTALL IN UND CLEANED ( MOVE TEMP LIE IEMICAL ROOM OANER BREAKI LTS ON SECURITY CONTROL TRAN IOOSTER PUMP IFIE GLASS AND IP MOTOR 1 2° GATE VALVE EVEL TRANSOL D MANWAY NTROLS VIELL MOTOR C LAR RELEASE Y VELL MOTOR C AIR RELEASE Y	R TRANSFER 1 AND 2 MANWAY GST GST GST GST BREAKER ER VIGHT POLE NSFORMER 3 STARTER D SUPPORTS		\$967. \$1,196. \$3,631. \$559. \$615. \$1,103. \$3,995. \$577. \$716. \$1,742. \$846. \$4,790.
IPT PROBES  D BP MOTOR 1 D GENERATOR WATER PLANT D GENESTALL IN MOD CLEANER ON CLEANER ON CONTROL OVER TEMP WIR IEMICAL ROOM OANER BREAKI LTS ON SECURITY ITE GLASS AND P MOTOR 1 22 GATE VALVE EVEL TRANSOL D MANWAY NTROLS VELL MOTOR C VELL MOTOR C AIR RELEASE Y AIR GELEASE Y AIR GELEATE Y AIR GELEASE Y AIR GELEASE Y AIR GELEASE Y AIR GELEATE Y AIR GELEASE Y AIR GELEATE Y AIR GEL	AND 2  MANWAY GST GST RING BREAKER ER VIGHT POLE SFORMER 3 STARTER 5 SUPPORTS		\$967. \$1,196. \$3,631. \$559. \$615. \$1,103. \$3,995. \$577. \$716. \$1,742. \$846. \$4,790.
D BP MOTOR 1 D GENERAL MANUAY ID REINSTALL M NOVE TEMPO O ONAFE BEAGA LTS ON SECURITY OOSTER PUMP ITTE GASS AND IP MOTOR TEAM TO MANUAY ITTE GASS AND IP MOTOR TEAM TO MANUAY ITTE GASS AND IP MOTOR TEAM OOSTER PUMP ITTE GLASS AND IP MOTOR TEAM OF THE	AND 2  MANWAY GST GST RING BREAKER ER VIGHT POLE SFORMER 3 STARTER 5 SUPPORTS		\$3,631. \$559. \$615. \$1,103. \$3,995. \$577. \$716. \$1,742. \$846. \$4,790.
ED GENERATOR WATER PLAN MATER VALUE D MANWAY ID REINSTALL IN NOD CLEANED ( OVE TEMP WIR GEMICAL ROOM OANER BREAKI LITS ON SECURITY CONTROL TRAN OOSTER PUMP ITE GLASS AND IP MOTOR 1  2° GATE VALVE EVEL TRANSOL D MANWAY NTROLS VIELL MOTOR C VELL MOTOR C AIR RELEASE V AIR RELEASE V	AND 2  MANWAY GST GST RING BREAKER ER VIGHT POLE SFORMER 3 STARTER 5 SUPPORTS		\$559. \$509. \$615. \$1,103. \$3,995. \$776. \$716. \$1,742. \$846. \$4,790.
WATER PLANT D MANWAY ID REINSTALL IN NOD CLEANED O. MOVE TEMP WIR IEMICAL ROOM OANER BREAKL ITS ON SECURITY CONTROL TRAN OOSTER PUMP ITE GLASS AND IP MOTOR I 2° GATE VALVE EVEL TRANSOL D MANWAY NTROLS VELL MOTOR C AIR RELEASE Y	AND 2  MANWAY GST GST RING BREAKER ER VIGHT POLE SFORMER 3 STARTER 5 SUPPORTS		\$509. \$615. \$1,103. \$3,995. \$577. \$716. \$1,742. \$846. \$4,790. \$4,232.
D MANWAY ID REINSTALL N NDD CLEANED ( NOVE TEMP WIR EMICLAL ROUM OANER BREAKI LITS ON SECURITY CONTROL TRAN IOOSTER PUMP ISTE GLASS AND IP MOTOR 1 2° GATE VALVE EVEL TRANSOL D MANWAY NTROLS VELL MOTOR C AIR RELEASE \( \)	MANWAY GST GST RNG BREAKER ER / LIGHT POLE SSFORMER 2 3 STARTER D SUPPORTS	-2	\$615. \$1,103. \$3,995. \$577. \$716. \$1,742. \$846. \$4,790. \$4,232.
ID REINSTALL IN  IND CLEANED C.  WOVE TEMP WIR  IEMICAL ROOM  OANER BREAK!  LITS ON SECURITY  CONTROL TRAN- IOOSTER PUMP  IF GLASS AND  IP MOTOR 1  2° GATE VALVE  EVEL TRANSOL  D MANWAY  NTROLS  VELL MOTOR C.  AIR RELEASE V.	GST RING BREAKER ER / LIGHT POLE NSFORMER 2 3 STARTER O SUPPORTS	2	\$1,103. \$3,995. \$577. \$716. \$1,742. \$846. \$4,790. \$4,232.
NAD CLEANED O MOVE TEMP WIR MEMICAL ROOM OANER BREAKI CONTROL TRAN OOSTER PLIMP ITTE GLASS AND IP MOTOR 1 2° GATE VALVE EVEL TRANSOL MANWAY NTROLS VELL MOTOR C 1 AIR RELEASE \( \)	GST RING BREAKER ER / LIGHT POLE NSFORMER 2 3 STARTER O SUPPORTS	_	\$3,995. \$577. \$716. \$1,742. \$846. \$4,790. \$4,232.
IOVE TEMP WIR IEMICAL ROOM OANER BREAKILTS ON SECURITY CONTROL TRAN IOOSTER PUMP ITE GLASS AND IP MOTOR 1  2° GATE VALVE EVEL TRANSOL D MANWAY NTROLS VELL MOTOR C A AIR RELEASS V	RING BREAKER ER / LIGHT POLE NSFORMER ? 3 STARTER O SUPPORTS		\$577. \$716. \$1,742. \$846. \$4,790. \$4,232.
IEMICAL ROOM OANER BREAKI LTS ON SECURITY CONTROL TRAN IOOSTER PUMP ITTE GLASS AND IP MOTOR 1 2° GATE VALVE EVEL TRANSOL D MANWAY NTROLS VELL MOTOR C AIR RELEASE \	BREAKER ER / LIGHT POLE ISFORMER 2 3 STARTER 3 SUPPORTS		\$716. \$1,742. \$846. \$4,790. \$4,232.
OANER BREAKI LTS ON SECURITY CONTROL TRAN LOOSTER PUMP HITE GLASS AND IP MOTOR 1  2° GATE VALVE EVEL TRANSDL D MANWAY NTROLS VELL MOTOR C I AIR RELEASE \( \)	ER Y LIGHT POLE NSFORMER P 3 STARTER D SUPPORTS		\$846. \$4,790. \$4,232.
LTS ON SECURITY CONTROL TRAN IOOSTER PUMP ITE GLASS AND IP MOTOR 1  2" GATE VALVE EVEL TRANSDL D MANWAY NTROLS VELL MOTOR C I AIR RELEASE V	LIGHT POLE NSFORMER 3 STARTER SUPPORTS		\$846. \$4,790. \$4,232.
IOOSTER PUMP ITE GLASS AND IP MOTOR 1 2" GATE VALVE EVEL TRANSDL D MANWAY NTROLS VELL MOTOR C I AIR RELEASE \	3 STARTER SUPPORTS		\$4,232.
ITE GLASS AND IP MOTOR 1  2" GATE VALVE EVEL TRANSDL D MANWAY NTROLS VELL MOTOR C I AIR RELEASE \	SUPPORTS		
IP MOTOR 1  2° GATE VALVE EVEL TRANSDL D MANWAY NTROLS VELL MOTOR C I AIR RELEASE \			\$736
2" GATE VALVE EVEL TRANSDL D MANWAY NTROLS VELL MOTOR C			
2" GATE VALVE EVEL TRANSDL D MANWAY NTROLS VELL MOTOR C I AIR RELEASE \			\$5,992.
EVEL TRANSDU D MANWAY NTROLS VELL MOTOR C I AIR RELEASE \			\$5,041. \$3,749.
D MANWAY NTROLS VELL MOTOR C AIR RELEASE \	JUER		\$3,749.
NTROLS VELL MOTOR C AIR RELEASE \			\$1,063.
AIR RELEASE \			\$612
	CONTACTS		\$1,637.
	VALVE		\$2,490.
	AY		\$859.
ST 2			\$4,950.
R RELEASE VAL	.VE		\$951. \$1.015
IMER LEACH PUMP			\$1,015. \$2,400.
EAKING BLEACI	H DIDE		\$617.
ACKUP BLEACH			\$2,400.
ACKUP BLEACH			\$2,400.
ILTRONICS			\$1,123.
RELEASE VALVE	E		\$543.
GHTS/SECURIT	Y		\$840.
IR RELEASE VAL	LVE		\$3,462.
LEACH PUMP T	UBE		\$873.
IGE PROTECTION	JN		\$2,964. \$1,576.
	GF		\$1,576. \$3,365.
			\$698.
ED LIGHTS			\$1,452.
ATION VALVE H	HPT		\$1,182.
IN LINE/REPAIR	R PACKING		\$1,363.
VASHED HPT 2			\$1,565.
SATE VALVE BO	LTS BP2		\$2,066.
IR CONDITIONE	ER		\$1,656.
			\$1,441. \$34.199.
			\$6,532
ENERATOR			\$2,701.
TS SE ELA UN VA SAR UR	S T LEVEL GAU NERATOR BA D LIGHTS TION VALVE I I LINE/REPAIF ASHED HPT 2 TE VALVE BO C CONDITIONE STER PUMP 2	S T LEVEL GAUGE NERATOR BATTERIES D LIGHTS TION VALVE HPT I LINEREPAIR PACKING SSHED HPT TE VALVE BOLTS BP2 CONDITIONER ISTER PUMP 2 RELEASE VALVE	S I LEVEL GAUGE NERATOR BATTERIES D LIGHTS TION VALVE HPT LI LINEREPAIR PACKING SHED HPT 2 TE VALVE BOLTS BP2 CONDITIONER STER PLUMP 2 RELEASE VALVE

DATE	DESCRIPTION	COST
lon 15	INSTALLED SECURITY SYSTEM	\$1,288.06
Jan-15	REPLACED GENERATOR BATTERIES	\$667.04
	RESET GENERATOR ANNUCIATOR	\$610.57
Mar-15	RESET LIFT PUMP 3	\$1,482.46
	MONITORED LIFT STATION FABRICATED PANEL	\$3,005.93 \$830.67
	INSTALLED BATTERY CHARGER	\$555.10
Apr-16	DERAGGED LIFT PUMPS	\$2.080.85
May-16	REPLACED NATURAL GAS LINE	\$1,130.46
Jun-16	MODIFIED CHECK VALVE	\$756.50
	REINSTALLED LP3 CLEANED LIFT STATION	\$1,629.18 \$28,429.56
Jul-16	CLEANED LIFT STATION CLEANED LP 1	\$28,429.56
Aug-16	CLEANED BOTH LPS	\$2,012.46
Jun-16	PURCHASE LIFT PUMPS	\$85,987.55
Aug-16	PULL AND CLEAN LIFT PUMPS INSTALL LP 3	\$1,903.75 \$1,280.70
Aug-16 Sen-16	REPLACED BREAKERS AND OVERLOADS	\$6,292.44
Jul-17	PULL AND CLEAN LP 1 AND 2	\$918.11
Aug-17	CLEANED LIFT STATION AFTER HURRICANE	\$9,682.83
Aug-17	REPLACED RELAYS	\$601.40
Sep-17	REPLACED VENT REPLACED GENERATOR BATTERIES	\$2,133.56 \$1.091.78
	PULLED AND CLEANED LIFT PUMPS	\$1,112.30
	PULLED AND CLEANED LIFT PUMPS	\$847.71
	PULLED AND CLEANED LIFT PUMPS REAPRIED GUIDE RAILS	\$955.02
	PULL LP2	\$1,067.00 \$1,102.03
Oct-18	REPLACE DAMPENER	\$916.20
Oct-18	CLEANED LIFT STATION	\$5,459.65
	REPLACED SURGE PROTECTION	\$1,088.46
Oct-18	INSTALLED CONTROL PANEL EXHAUST FAN REPAIRED RAILS	\$2,303.94 \$2,661.12
Nov-18	INSTALLED SOFT START	\$2,792,44
Jan-19	REPAIRED LIFT PUMP 2	\$17,500.57
Jan-19	WIRED IN AND TESTED LP2	\$566.81
Jan-19	PULLED LP 1	\$989.51
	PURCHASED GUIDE RAIL BRACKET REPAIRED LP 1	\$825.00 \$18,168.47
	REPAIRED MIXER PUMPS	\$1,531,69
Apr-19	PULL LP 3	\$516.42
May-19	CLEANED LIFT STATION DUE TO GREASE	\$25,808.13
Jun-19	REPLACED GENERATOR BATTERIES REPLACED LP3 CONTACTS	\$643.69 \$1,722.82
Aug-19	PULL LP 2	\$1,053.77
Oct-19	WIRE IN AND TEST LP2	\$1,071.09
Oct-19	PICK UP/DELIVER MIXERS	\$536.03
	REPAIRED LP2 CHECK VALVE	\$2,761.35
	ADDITIONAL LS CLEANING REPAIRED GUIDE RAII	\$6,068.09 \$5,824.50
	REPLACE ALITO DIALER KEYPAD	\$1,622,73
Apr-20	PURCHASED/INSTALLED MIXERS	\$22,241.95
Apr-20	CLEANED LIFT PUMPS	\$1,176.33
Apr-20	REPAIRED 2" AIR RELEASE VALVE DEWIRED LP 1	\$509.15 \$1,186.28
May-20 May-20	PULL AND CLEAN LP 1 AND 2	\$1,182.94
May-20	INSTALL SPARE LP	\$1,075.10
Jun-20	CLEANED CHECK VALVE 1	\$1,279.05
Aug-20	REPAIRED LP 1	\$24,109.38
Aug-20	INSTALLED RENTAL GENERATOR REPLACED FLOATS	\$10,441.80 \$1,184.21
	REPLACED FLOATS REPLACED MISSING GENERATOR CABLES	\$1,703.30
Nov-20	PULLED AND DELIVERED MIXERS TO SHOP	\$1.587.56
	CLEANED LS	\$8,764.38
	GENERATOR RENTAL	\$9,026.56
Feb-21	CLEANED LS SET UP/TAKE DOWN GENERATOR	\$10,369.09 \$1,386.59
Apr-21	GENERATOR RENTAL	\$1,386.59 \$15,552.90
Mar-21	CLEANED LS	\$17,577.94
May-21	CLEANED LS ANNUAL ELECTRICAL PM	\$9,294.96 \$1,059.43
Mpv-21	GENERATOR RENTAL	\$8,023,40
Jun-21	GENERATOR RENTAL	\$4,011.70
	GENERATOR RENTAL	\$8,023.40
	INSTALLED NEW VFD LP 3	\$5,473.63
	DEWIRE AND PULL LP3 CLEANED LS	\$1,014.00 \$9,270.77
	GENERATOR RENTAL	\$8,023.40
Aug-21	CLEANED AND REPAIRED GUIDE RAILS	\$2,750.00 \$4,217.95
Sep-21	GENERATOR RENTAL	
	CLEANED LP1 CHECK VALVE REPLACED LIGHT BULBS	\$1,457.50 \$1,770.14
Sep-21	CLEANED LS	\$6.050.84
Oct-21	REPLACED CHECK VALVE 1	\$5,678.55
	CLEANED LS	\$1,632.96
	GENERATOR RENTAL	\$4,217.96
Nov-21 Nov-21	CHECK ATS AND WIRE UP GENERATOR GENERATOR RENTAL	\$1,619.54 \$2,367.19
Nov-21	CLEANED CHECK VALVE 1	\$1,055.41
Nov-21	REBUILT GENERATOR	\$33,643.72
Oct-21	GENERATOR RENTAL	\$4,011.70
Mar-22 Mar-22	REPAIRED AUTO DIALER PURCHASED TRACK MATS	\$1,264.48 \$6,628.60
	CLEANED LIFT STATION	\$17,282.94
Jul-22	PULL AND CLEANED LP2	\$2,899.34
Jun-22	CLEANED LIFT STATION	\$8,849.39

REPAIR	LIFT STATION #2			
DATE	DESCRIPTION	COST		
Ans 16 DER	AGGED PUMPS	\$1,392.91		
	ALLED NEW CABLE HOLDERS	\$1,073.97		
	NED LIFT STATION	\$859.60		
	OWER/TRANSFER SWITCH GLITCH	\$1,463.09		
	NED ATS AFTER HURRICANE	\$582.88		
Apr-18 PULL	FD LP3	\$715.18		
Jun-18 REPL		\$12,164.02		
Jun-18 CLEA	NED LIFT STATION	\$2,246,24		
Sep-18 REPL	ACED GENERATOR	\$37.950.00		
Dec-18 REPL	ACED LP2 IMPELLER	\$3,968,13		
Dec-18 REPLACED LP1 IMPELLER		\$3,982,48		
Jan-19 REPLACED LP 1 HANDLE		\$715.74		
May-19 CLEANED LIFT STATION		\$2,020.88		
Dec-19 PULL AND CLEAN LP1		\$563.98		
Dec-19 UPDATE DIALER		\$537.73		
Oct-20 CLEANED LIFT STATION		\$1,573.39		
	ACED FLOAT	\$1,375.22		
	STIGATE CONTROLLER	\$1,666.30		
	ACED FLOATS	\$2,129.48		
	NED LIFT STATION	\$1,377.42		
Mar-22 REPL	ACED HYDRO RANGER	\$3,583.75		
TOTA	L	\$81,942.39		
LIFT STATION #3				

	LIFT STATION #3	
REPAIR DATE	DESCRIPTION	COST
Jan-15 Feb-15 Nov-15 Mar-16 Oct-16 May-17 Aug-17 Sep-17 Sep-17 Sep-17 Apr-18 Apr-18 Jun-18 Jun-18 Jan-19 Apr-19 May-19 Cot-20 Oct-20	INSTALLED SECURITY SYSTEM REPARED LAT (ACTS ATS REPARED LATE (ACTS ATS REPAR	\$1,345,27 \$3,375,28 \$3,376,28 \$15,38
	TOTAL	\$76,723.08

AMERICAN  ADMINISTRATION  AND THE STREET, CALLED AND STREET, CALLED AN	Oct-18 8519 REBAWOOD - C Oct-18 20330 ATASCOCITA SHORES - I Oct-18 20320 ATSCOCITA SHORES - C Sep-18 8203 AMBER COVE - C Dec-18 18918 TOWN CENTER - C	\$4,589.81 \$5,149.74 \$5,654.12 \$3,281.84 \$8,337.57	GRAND TOTAL	\$571,635.43
AMERICAN  AMERICAN  AND 18 PATRICINES (A.S. 1987)  AND 18 PATR	Aug-18 20015 LEGEN OAKS - C Sep-18 20327 ACAPULCO COVE - C Sep-18 8222 AMBER COVE - C Sep-18 8815 SUMMIT PINES - C Oct-18 8519 REBAWOOD - C	\$4,867.77		
AMPRIS	Aug-18 7806 PINE GREEN - C Aug-18 ATASCOCITA SHORES Aug-18 8306 BUNKER BEND - C	\$12,704.48 \$2,266.60		
AMPRISO  AMP	Aug-18 20228 SUNNY SHORES - C Aug-18 20607 ATASCOCITA SHORES - C	\$2,620.43 \$4,672.74 \$1,502.12		
### ADMERS  ***OFFITTION FOR COLOT AND COLOT A	Jun-18 8734 PINES PLACE - C Jun-18 8750 PM 1980 E Aug 19 20010 SWEETCLIM EOREST	\$778.31 \$3,458.34 \$7,779.47		
AMPEN  AM	Jun-18 20263 ATASCOCITA SHORES - I Jun-18 8735 PINES PLACE - I	\$4,686.21 \$1,517.70 \$1,389.46	Sep-22 8009 FM 1960 - i	\$4,202.40
MODIES	May-18 20502 RIVERSIDE PINES - I Jun-18 20007 PINEHLIRST REND - I	\$1,923.14 \$2,164.48 \$1,868.61	Aug-22 7914 TWELFTH FAIRWAY - I Aug-22 8006 FM 1960 - C	\$2,174.74 \$8.048.30
MODISSE  MOD	May-18 8014 PINE CUP - C May-18 19520 PINEHURST TRAIL - C May-18 ATASCA OAKS-FM 1960-C	\$3,541.21 \$6,334.31 \$3,150.28	Jun-22 8751 FM 1960 - C Jul-22 8406 ATASCOCITA LAKE WAY - C Aun-22 8602 FM 1960 - I	\$10,013.35 \$6,765.95 \$1,437.32
### MODISTAN	Apr-18 7814 TWELFTH FAIRWAY - C	\$3,145.69 \$4,227.35	Jun-22 8411 FM 1960 - C Jun-22 34 KINGS RIVER COURT - I	\$10,187.16 \$1,213.94
### MODISTAN	Apr-18 8214 SHOREGROVE - C Apr-18 20503 ATASCOCITA SHORES - C Apr-18 8019 REBAWOOD - C Apr-18 8311 LAIDEL   CASE   C	\$8,804.99 \$6,436.23 \$2,935.94	May-22 16 KINGS RIVER COURT - I May-22 76/3 KINGS RIVER CIRI F - I	\$5,303.41 \$1,149.17 \$3,145.59
Money	Mar-18 8731 PINES PLACE - C Mar-18 8731 PINES PLACE - C	\$4,431.94 \$3.431.57	Apr-22 20927 ATASCOCITA POINT - I Apr-22 19511 SANDY SHORE - C Apr-22 2019 ATASCOCITA SHORE - C	\$9,293.63
Money	Jan-16 ATASCA CAKS HYDRANT Jan-18 20015 LEGEND OAKS - C Jan-18 8726 TIMBER VIEW - C Feb-18 8118 PINE GREEN - C	\$3,448.57	Mar-22 20010 EIGHTEENTH FAIRWAY - I Apr-22 7435 FM 1980 EAST Mar-22 20403 WOODSONG - I Apr-22 8001 FM 1980	
MARCHAN MODIFICATION CO. 1. 1. 1. 1. 1. 1. 1. 1. 1. 1. 1. 1. 1.	Dec-17 8423 REBAWOOD - C Dec-17 20419 ATASCOCITA SHORES Jan-18 8010 REBAWOOD - C 199-18 ATASCA CARC HYDEANT	\$4,573.32 \$2,359.29 \$3,666.96 \$605.33	Mar-22 6811 ATASCOCITA ROAD - I Mar-22 7927 FM 1960 EAST - C Mar-22 20278 IV POINT CIRCLE - I Mar-22 20010 FIGHTEFATTI FARMAN I	\$3,559.63
MARCHAN MODIFICATION CO. 1. 1. 1. 1. 1. 1. 1. 1. 1. 1. 1. 1. 1.	Dec-17 KINGS PARKWAY - HYDRANT - Dec-17 ATASCA OAKS - HYDRANT Dec-17 ATASCA OAKS/KINGS PARKWAY - HYDRANTS	\$2,139.33 \$748.31 \$3,731.55	Feb-22 8514 FM 1960 EAST - C Mar-22 20007 ATASCA VILLAS - C Mar-22 8003 PPINE CUP - I	\$9,852.67 \$5,805.67 \$1,751.43
March   Model   March   Marc	Oct-17 8810 TIMBER VIEW - C Oct-17 8410 BUNKER BEND - C Nov-17 20430 PERRYCIAK-C	\$2,578.62		\$1,655.06 \$1,250.47
### MAGESTA PAGE 1 NOTE   1.00	Oct-17 19611 PINE ECHO - C Oct-17 20510 PERRYOAK - C	\$7,316.28 \$1,507.52	Jan-22 20246 ATASCOCITA LAKE - I Feb-22 8323 LAUREL LEAF - I	\$20,955.95 \$4,076.94
### MAGESTA PAGE 1 NOTE   1.00	Oct-17 8930 SHORE VIEW - C Oct-17 8723 PINES PLACE - C	\$2,539.85 \$3,143.95	Oct-21 7041 FM 1960 E - C Nov-21 KROGER - INSTALL VALVE Jan-22 8306 BUNKER BEND - I	\$17,056.33 \$2,877.33
### ADDRESS  OOST  JUST 1997  JUS	Sep-17 8026 SEVENTEENTH GREEN - I Sep-17 7807 CHERRY PLACE CT - C	\$10,216.71 \$2,266.92 \$9.872.10	Nov-21 8114 REBAWOOD - I	\$1,692.97 \$1,055.27
### AGORESS  COST  Land 19 MART AGOCTA AGOST AGO	Jul-17 7915 DEATON - I Aug-17 8018 PINE CUP DR Aug-17 20310 Arrow Cove Dr	\$1,036.75	Sep-21 19911 SWEETGUM FORET - C Sep-21 8123 17TH GREEN - I Oct-21 7927 FM 1990 EAST - C	\$4,143.90 \$1,870.59 \$4,477.16
### ADDRESS  COST	May-17 MATERIALS FOR 16 VALVES	\$577.50 \$17,811.55 \$11,438.22	Aug-21 8727 FM 1960 - C Sep-21 7130 FM 1960 - C	\$1,867.67 \$1,019.78 \$5,678.55
### ADDRESS  COST  Jun 16 SEPTIFICATION: C	Jun-17 7411 FM 1960 E	\$1,118.25 \$2,794.00	Aug-21 6924 FM 1960 C Aug-21 6721 FM 1960 - C Jul-21 6300 FM 1960 - C	\$3,075.58 \$1,148.58
### ADDRESS  **COST***   Juni5-16 MEZ PRESS PLACE: C. MISCOCTA RD	Jun-17 8811 PINE SHORES DR Jun-17 20411 SPOONWOOD DR Jun-17 8735 PINES PLACE DR - C	\$2,153.64 \$3.545.23	Jul-21 FM 1960 - 2594541 Aug-21 20214 ATASCOCITA LAKE - I	\$21,794.23 \$3,337.85
### ADDRESS  OBST  Jun-19 8007 PRISE PACE - C  Jun-19 2007	May-17 7815 MAGNOLIA COVE CT Jun-17 8750 FM 1960 E	\$2,803.37 \$913.13	Jun-21 FM 1960 - BURGER KING Jun-21 FM 1960 - PANDA EXPRESS	\$1,430.00 \$4,963.47 \$2,648.97
Description	Apr-17 19510 SUNCOVE - C May-17 8619 PINES PLACE - C May-17 20335 ACAPULCO COVE - I	\$2,603.08 \$2,353.85 \$2,286.13	Jun-21 FM 1960 - 2585563	\$1,266.71 \$1,193.96 \$3,852.26
DANK  ADDRESS  OST  Jun-19 8007 PRESP PAGE - C  \$1,0007	Mar-17 20010 FAWN HOLLOW - C Mar-17 8739 PINES PLACE - C Apr-17 19926 EIGHTEENTH FAIRWAY - I	\$6,007.08 \$2,120.55	Jul-21 20307 SUNNY SHORES - I Jul-21 7126 FM 1960	\$2,598.11 \$2,840.99
DANK  ADDRESS  OST  Jun-19 8007 PRESP PAGE - C  \$1,0007	Jan-17 20266 IVY POINT - C Feb-17 8102 TWELFTH FAIRWAY - C Mar-17 8319 LAUREL LEAF - C	\$2,705.39 \$735.54	May-21 7417 FM 1960 May-21 7811 LAKE MIST - C	\$1,704.52 \$24.526.57
### ADDRESS	Jan-17 8406 ATASCOCITA LAKE WAY - C Dec-16 7501 FM 1960 EAST - C Feb-17 20006 LUCIA - I	\$23,597.73 \$2,046.02	Apr-21 FM 1980 May-21 19211 W LAKE HOUSTON May-21 7501 FM 1980	\$10,233.38 \$4,346.71
### ADDRESS	Dec-16 20331 ACAPULCO COVE - C Dec-16 20342 ALLEGRO SHORES - C Jan-17 7514 PINEHURST TRAIL - C	\$4,653.77 \$4,723.78	Mar-21 8215 AMBER COVE - C Mar-21 19240 W LAKE HOUSTON Apr-21 7214 FM 1960	\$4,616.04 \$2,838.16
### ADDRESS	Nov-16 6626 FM 1960 EAST - C Nov-16 8111 PINE GREEN - C Dec-16 7910 SEVENTEENTH GREEN - C	\$3,515.75 \$2,094.02 \$4,720.61	Mar-21 7625 FM 1960 E - C Mar-21 8411 FM 1960 - C Mar-21 7710 LAGO VISTA - I	\$14,305.99 \$1,155.64 \$3,425.63
### ADDRESS	Nov-16 8010 TWELFTH FAIRWAY - C Nov-16 19918 SWEETGUM FOREST - C Nov-16 20015 MAGNOLIA BEND - I	\$3,400.30 \$2,748.21 \$1,653.26	Feb-21 8722 TIMBER VIEW - C Feb-21 8019 SEVENTEENTH GREEN - C Feb-21 7806 MAGNOLIA COVE - I	\$4,492.50 \$5,775.22 \$1,442.50
### ADDRESS	Nov-16 8122 TWELFTH FAIRWAY - C Nov-16 20018 PINEHURST PLACE - C Oct-16 6725 ATASCOCITA ROAD - C	\$2,382.16 \$969.47 \$3,655.78	Dec-20 20319 SPOONDWOOD - I Jan-21 20110 ATASCOCITA LAKE - I Feb-21 18918 TOWN CENTER - C	\$2,915.18 \$2,994.38 \$1,893.55
### ADDRESS	Oct-16 8115 PINE GREEN - C Oct-16 20103 MAGNOLIA BEND - C Oct-16 8322 SHOREGROVE - I	\$3,567.03 \$2,416.66	Oct-20 8300 FM 1960 - C Oct-20 FM 1960 Nov-20 8311 ATASCOCITA LAKE - I	\$18,984.35 \$3,494.13
### ADDRESS OST  MATE ADDRESS COST  Jan-19 8025 PRINGE PLACE - C  \$4.320.32  Jan-19 8025 MAGNICULA GENERAL - C  \$	Sep-16 8523 PINES PLACE - C	\$1,115.74 \$3,078,73	Oct-20 19818 SWEETGUM FOREST - C Oct-20 8003 SEVENTEENTH GREEN - C Oct-20 8002 TWELFTH FAIRWAY - I	\$4,106.41 \$4.457.91
### ADDRESS ONT:    Jun-19 ### ADDRESS	Aug-16 20347 ACAPULCO COVE - C Aug-16 7707 PINE CUP - I Sep-16 8906 SHOREVIEW - I	\$1,962.85 \$2,270.74	Sep-20 20518 FOREST STREAM - C	\$9,852.50 \$2,255.06
### ADDRESS ONT:    Jun-19 ### ADDRESS	Jul-16 7807 CMERKY PLACE CT - I May-16 7815 LAKE MIST COURT - I Jul-16 19507 AUTUMN CREEK - C	\$2,037.52 \$6.193.83	Aug-20 20510 PERRYOAK - C	\$3,330.52 \$6,813.24
### ADDRESS ONT:    Jun-19 ### ADDRESS	Jul-16 8722 SUMMT PINES - I Jul-16 19511 NEHOC - I Jul-16 7807 CHERRY PLACE CT - I	\$664.23 \$1,042.55	Aug-20 21102 ALASCOCITA MINES - C Aug-20 20510 RIVERSIDE PINES - C Aug-20 8007 TWELFTH FAIRWAY - C Aug-20 19298 W LAKE HOLISTON	\$2,261.27 \$3,812.63
### ADDRESS COST  Jan-19 8025 SHREPVEW - C  \$1,30.3.0  Jan-19 8025 FRIEST PAGE - C  \$2,40.3.0  Jan-19 8025 FRIEST PAGE - C  \$2,40.3.0  Jan-19 8025 FRIEST PAGE - C  \$3,20.3.0  Jan-19 8025 FRIEST PAGE - C  \$4,40.3.0  Jan-19 8025 FRIEST PAGE - C  \$4	Jun-16 8202 ARROW COVE - C Jul-16 8015 SEVENTEENTH GREEN - C	\$5,925.15 \$2,039.37	Jul-20 20249 AT ASCOCITA DAKE - C Aug-20 19710 SWEET FOREST - I Jul-20 20408 DAWN MIST - I	\$3,219.16 \$1,600.83
### ADDRESS COST  Jan-15 ROSC PINES PLACE - C  \$1,303.53  Jan-15 ROSC PINES PLACE - C  \$2,401.53  Jan-15 ROSC PINES PLACE - C  \$2,401.53  Jan-15 ROSC PINES PLACE - C  \$3,203.54  Jan-15 ROSC PINES PLACE - C  \$4,401.53  Jan-15 ROSC PINES PLACE - C	May-16 20323 ATASCOCITA SHORES - C May-16 20323 ATASCOCITA SHORES - C May-16 20323 ATASCOCITA BINES - C	\$3,146.90 \$8,421.19	May-20 20080 SUNNY SHORES - C May-20 20080 SUNNY SHORES - C Jun-20 7821 FM 1980 E - C	\$3,083.68 \$1,207.69
### ADDRESS COST Jan-15 ROSC PINES PLACE - C Jan-15 ROSC P	Apr-16 8202 SHOREGROVE - C Apr-16 19726 SWEET FOREST - I May-16 8322 SHOREGROVE - I Mou-18 ATASCA DAYS EV - C	\$940.57 \$716.40	May-18 1 NOBLE RUN - I	\$3,768.72 \$513.87
### ADDRESS COST  Jan-19 8025 SHREVIEW - C  \$1,33,12  Jan-19 8025 FRIGE TACE - C  \$1,30,12  Jan-19 8025 FRIGE TACE - C  \$1,30,12  Jan-19 8025 FRIGE TACE - C  \$2,20,12  Jan-19 8025 FRIGE TACE - C  \$3,20,64  Jan-19 8025 FRIGE TACE - C  \$3,20,64  Jan-19 8025 FRIGE TACE - C  \$4,20,64  Jan-19 8025 FRIG	Mar-16 2031bit SUNNY SHORES - C Dec-15 8300 FM 1980 EAST - C Mar-16 19619 GAMBLE OAK - C Apr-16 8202 SHOREGROVE - C	\$3,442,58	May-20 19511 AMARKON COURT - C May-20 19510 SWEETGUM FOREST - C May-20 20410 PERRYOAK - I May-20 8707 PINES PLACE - I	
### ADDRESS ### AD	Nov-15 20010 EIGHTEENTH FAIRWAY - I Nov-16 8014 PINE CUP - I Mar-16 20315A SUNNY SHORES - C	\$3,280.48 \$2,097.78	Apr-20 8114 PINE GREEN - c	\$3,466.05 \$1,961.91
### ADDRESS COST DATE ADDRESS COST Jan-19 8025 SHREVIEW - C \$1,33,32 C \$1,30,13 C \$1,30,	Feb-16 20510 RIVERSIDE PINES - C	\$1.959.73	Apr-20 20507 FOREST STREAM - I Apr-20 19623 HURSTWOOD - I	\$1,131.41 \$1,533.44 \$1,207.69
### ADDRESS OST  MATERIAL ADDRESS OST  Jan-19 8025 PRINCE PLACE - C  \$ 4,328.75  Jan-19 8027 PRINCE PLACE - C  \$ 4,328.75  Feb-19 8023 ATSCOCTTA LARE - 1  \$ 2,588.77  Feb-19 8023 ATSCOCTTA LARE - 1  \$ 2,588.77  Feb-19 8023 ATSCOCTTA LARE - C  \$ 2,691.35  Man-19 8028 ATSCOCTTA LARE - C  \$ 3,403.55  Man-19 8028 ATSCOCTTA LARE - C  \$ 3,300.50  Jan-15 2022 PRINCENOM - C  \$ 3,403.55  Man-19 8028 ATSCOCTTA LARE - C  \$ 3,403.55	Jan-16 19511 SWEETGUM FOREST - C Nov-15 8602 PINE SHORES - I	\$2,225.98 \$2,102.09 \$556.01	Mar-20 19907 PINEHURST TRAIL - I Mar-20 20220 ATASCOCITA SHORES - C Mar-20 8503 PINES PLACE - c	\$4,387.88 \$2,887.00 \$3,289.96
### ADDRESS COST DATE ### ADDRESS COST Jan-19 8025 PRICE T-C	Dec-15 20115 ATASCOCITA SHORES - I Jan-16 8007 SEVENTEENTH GREEN - C	\$6,256.40 \$4,903.00 \$2,936.31	Feb-20 20514 PERRYOAK - I Feb-20 8015 SEVENTEENTH GREEN - C Feb-20 19503 ATASCOCITA SHORES - I	\$8,899.16 \$3,740.17
### ADDRESS   Jun-19 8855 SHREVIEW - C	Dec-15 20411 PERRYOAK - I Nov-15 20115 MAGNOLIA BEND - C Jan-16 8218 AMBER COVE - I	\$1,902.17 \$1,644.72 \$1,903.00	Jan-20 7503 KINGS RIVER - C Jan-20 7702 PINEHLIRST SHADOW - C	\$3,475.19 \$5,211.67
### ADDRESS COST Jan-19 8025 SHREVIEW - C \$1,313.25 Jan-19 8025 PRISE PLACE - C \$1,323.25 Jan-19 8025 PRISE PLACE - C \$1,324.25 Jan-19 8025 PRISE	Nov-15 19515 GAMBLE OAK - C Nov-15 20006 LEGEND OAK - C Nov-15 20339 ALLEGRO SHORES - C	\$1,568.42 \$4,049.35 \$4,935.76		\$3,834.88 \$5,074.19
### ADDRESS COST Jan-19 8025 SHREVIEW - C \$1,313.25 Jan-19 8025 PRISE PLACE - C \$1,323.25 Jan-19 8025 PRISE PLACE - C \$1,324.25 Jan-19 8025 PRISE	Oct-15 8022 TWELFTH FAIRWAY - C Oct-15 19703 SWEET FOREST - C Nov-15 20407 SUNNY SHORES - C	\$12,269.95 \$1,919.39 \$2,556.33	Dec-19 19514 SANDY SHORE - C Dec-19 20914 ATASCOCITA POINT - C Jan-20 8423 ATSCOCITA LAKE WAY - C	\$3,340.57 \$4,932.70
### ADDRESS COST Jan-19 8002 SHREVIEW - C \$1,33,13,20 Jan-19 8002 PRISE PLACE - C \$3,20,30 Jan-19 8002 PRISE PLACE - C \$4,30,30 Jan-19 8003 PRISE PLACE - C \$4,30,30 Jan-19 8003 PRISE PLACE - C Jan-19 8003 PRISE PLACE -	Oct-15 7807 BEAVER LAKE - C Oct-15 8930 SHOREVIEW - C Oct-15 8218 AMBER COVE - C	\$1,034.92 \$1,171.50	Nov-19 7011 FM 1960 - C Dec-19 20266 IVY POINT - C Dec-19 20123 SUNN Y SHORES - C	\$3,246.32 \$4,088.15
### ADDRESS COST Jan-19 8025 SHREVIEW - C \$1,313.25 Jan-19 8025 PRISE PLACE - C \$1,323.25 Jan-19 8025 PRISE PLACE - C \$1,324.25 Jan-19 8025 PRISE	Oct-15 6300 FM 1960 Oct-15 20319 ATASCOCITA SHORES Oct-15 19606 HURSTWOOD - C	\$5,442.06 \$9.045.70	Oct-19 19619 PINE CLUSTER - C Oct-19 PINE ECHO - C Oct-19 PINES PLACE - C	\$3,702.60 \$2,803.00
### ADDRESS COST Jan-19 8025 SHREVIEW - C \$1,313.25 Jan-19 8025 PRISE PLACE - C \$1,323.25 Jan-19 8025 PRISE PLACE - C \$1,324.25 Jan-19 8025 PRISE	Oct-15 19607 AUTUMN CREEK - C Oct-15 8331 LAUREL LEAF - C Oct-15 19623 AUTUMN CREEK - C	\$2,661.06 \$3,068.52	Oct-19 20700 ATASCOCITA SHORES - I Oct-19 SUNNY SHORES - C Oct-19 2020 ATASCOCITA LAKE - C	\$1,115.54 \$2,476.59
### ADDRESS COST Jan-19 8025 SHREVIEW - C \$1,313.25 Jan-19 8025 PRISE PLACE - C \$1,323.25 Jan-19 8025 PRISE PLACE - C \$1,324.25 Jan-19 8025 PRISE		\$1,182.14 \$4.325.73	Oct-19 19703 SWEETGUM FOREST - I Oct-19 20403 WOODSONG - I Oct-19 8026 TWEFLTH FAIRWAY - C	\$1,072.41 \$4,164.82
### ADDRES  ***OST***   Jan-19 8055 SHREVEW - C	Oct-15 8723 PINES PLACE - C Oct-15 20506 ATASCOCITA SHORES - C Sep-15 20310 SPOONWOOD - C	\$3,747.85 \$3,661.83	Aug-19 20111 EIGHTEENTH FAIRWAY - I Aug-19 8300 FM 1960 - I Sep-19 8803 PINES PLACE - C	\$1,941.12 \$3.996.45
### ADDRES ### ADDRES ### COST ### ADDRES ### COST ### ADDRES ###	Oct-15 7802 HURST FOREST - C Aug-15 8315 SHORE GROVE - C Oct-15 20543 ATASCOCITA SHORES - C	\$1,788.86 \$1,788.86 \$514.21 \$3,394.63	Aug-19 8300 FM 1960 - C Aug-19 8742 TIMBER VIEW - C Aug-19 8742 TIMBER VIEW - C	\$3,212.52 \$1,322.76 \$10,641.36 \$4,208.90
## ADDRES ## ADDRES ## COST ## ADDRES ## COST ## ADDRES ## COST ## ADDRES ##	Oct-15 20206 ATASCOCITA LAKE	\$3,199.05 \$1.366.75	Jul-19 8419 PINE SHORES - C Jul-19 KINGS PARKWAY FV - C Aug-19 RROZ FM 1960 - C	\$5,084.61 \$2,641.50
### ADDRES COST Jan-19 8954 SHREVEW - C \$1,313.22  Jan-19 8957 PINES PLACE - C \$4,328.75  Jan-19 8057 PINES PLACE - C \$2,326.85  Jan-19 8057 PINES PLACE - C \$3,336.85  Jan-19 8057 PINES PLACE - C \$3,368.85  Jan-19	Sep-15 7903 DEATON - C Aug-15 8003 HURST FOREST - C Aug-15 19711 HURSTWOOD - C	\$993.98 \$993.98	Jun-19 6603 ATASCOCITA ROAD - I Jun-19 8307 LAUREL LEAF - I	\$1,401.13 \$2,899.79 \$2,832.29
### ADDRES COST Jan-18 8955 SHREVIEW - C \$1,313.22  Jan-18 8957 PINES IT AGE. C \$4,308.35  Jan-18 2025 PINES IT AGE. C \$4,308.35  Jan-18 2025 PINES IT AGE. C \$4,308.35  Jan-18 2025 PINES IT AGE. C \$4,308.35  Feb-15 WILKE HOUSTON, FM 1900  \$1,736.67  Feb-15 2025 ALLEGOS GHORES - I \$1,148.07  Mar-18 2025 ALLEGOS GHORES - I \$1,48.07  Mar-18 2025 ALLEGOS GHORES - I \$2,488.44  Mar-18 1911 TS SHOREVEW - C \$2,248.45  Mar-18 1911 TS SHOREVEW - C \$2,24	Jul-15 20339 ATASCOCITA SHORES - C Jul-15 CLEANED AND OPERATED VALVES Jul-15 19611 PINE CLUSTER - C	\$6,434.08 \$10.293.06	Jun-19 8019 SEVENTEENTH GREEN - C Jun-19 20007 EIGHTEENTH FAIRWAY - I Jun-19 7211 ATASCOCITA ROAD - I	\$8,023.69 \$2,741.94 \$676.47
### ADDRES COST Jan-19 8954 SHREVEW - C \$1,313.22  Jan-19 8957 PINES PLACE - C \$4,328.75  Jan-19 8057 PINES PLACE - C \$2,326.85  Jan-19 8057 PINES PLACE - C \$3,336.85  Jan-19 8057 PINES PLACE - C \$3,368.85  Jan-19	Jun-15 8203 MAGNOLIA GLEN - I Jun-15 20315 ARROW COVE - C Jun-15 PINE ECHO;PINE SHORES - I	\$2,861.71 \$3,915.68 \$3,967.68	May-19 8346 ATASCOCITA LAKE WAY - C May-19 DISTRICT AREA - METER TESTING Jun-19 7711 PINE CUP - C	\$4,363.14 \$12,111.00 \$3,314.00
### ADDRES COST Jan-19 8954 SHREVEW - C \$1,313.22  Jan-19 8957 PINES PLACE - C \$4,328.75  Jan-19 8057 PINES PLACE - C \$2,326.85  Jan-19 8057 PINES PLACE - C \$3,336.85  Jan-19 8057 PINES PLACE - C \$3,368.85  Jan-19	Jun-15 KINGS RIVER;ATASCOCITA SHORES - I Jun-15 7803 LAKE MIST - C Jun-15 20422 PERRYOAK - C	\$2,467.00 \$57,350.34 \$3,480.62	Apr-19 8343 ATASCOCITA LAKE WAY - I Apr-19 KINGS PARKWAY; FM 1960 May-19 8303 ACAPULCO COVE - I	\$5,779.41 \$4,448.37 \$2,789.52
### ADDRES COST ### 2.058 SHIREPLYEN C \$1.33.25 ### 2.055 PERFYONA C \$4.30.25 ### 2.055 PERFYONA C \$4.30.25 ### 2.055 PERFYONA C \$4.50.25 ### 2.055 PERFYONA	Mar-15 8406 ATASCOCITA LAKE WAY - C Jun-15 21222 ATASCOCITA PLACE - I Jun-15 PINE ECHO;PINE SHORES - C	\$2,491.30 \$2,135.64 \$4,643.85	Mar-19 18915 ATASCA OAKS - C Mar-19 7806 BEAVER LAKE - C Mar-19 8247 MAGNOLIA GLEN - I	\$767.27 \$3,399.42 \$1,271.55
EPAIR         Jan-19 8954 SHIREVIEW - C         \$3,133.26           DATE         ADDRESS         COST         Ign-10 20508 DEDRY/OAK - C         \$4,38.37	Feb-15 W LAKE HOUSTON; FM 1960 Feb-15 20350 ALLEGRO SHORES - I Mar-15 8338 ATASCOCITA I AKE WAY - C	\$1,736.47 \$1,148.67	Feb-19 6909 ATASCOCITA RD - I Mar-19 8510 PINES PLACE - C Mar-19 19511 SHOREVIEW - I	\$4,981.66 \$2,932.66
FPAIR	Jan-15 8627 PINES PLACE - C	\$4,328.75	Jan-19 20014 EITHGEENTH FAIRWAY - C Jan-19 20515 RIVERSIDE PINES - C	\$4,679.65 \$2,197.77
WATER LINE REPAIRS Inc. 10 20223 ALL EGRO SHOPES . C \$1.428.55		COST	Ign. 10 20526 PERRYOAK - C	

## HARRIS COUNTY MUNICIPAL UTILITY DISTRICT NO. 132 HISTORICAL MAJOR MAINTENANCE SUMMARY Expenses \$2000 and Over Sep-22

	WATER PLANT #1	
REPAIR		
DATE	DESCRIPTION	COST
Jun-15	REPLACED MERCOID SWITCH	\$975.87
Jul-15	REPLACED AIR LINE	\$600.49
Jun-15	INSTALLED WELL LOANER MOTOR	\$1,320.23
Nov-15	REPAIRED WELL 1	\$53,468.64
Jun-16	REPLACED 12" CHECK VALVE	\$3,424.14
	CLEAN GST 1	\$15,892.56
	REPAIRED ATS	\$4,949.32
	CLEANED THE GST	\$4,770.49
	CLEANED GST AND HPT	\$6,234.49
Aug-17 REPLACED BP CONTACTS & WP2 \$6,923		
		\$42,445.70
		\$3,054.39
		\$5,101.70
Aug-18 REPLACED AIR COMPRESSOR BELT		\$2,257.20
Dec-18 REPLACED SOFT START \$		\$10,621.02
Jan-19	REPAIRED WELL MOTOR	\$29,801.20
Jan-19	REPAIRED WELL MOTOR	\$29,801.20
Jun-19	REPLACED BLEACH PUMP	\$2,400.00
Jul-19	INSTALLED BACKUP BLEACH PUMP	\$2,400.00
Aug-19	REPLACED SOIL FROM BLEACH LEAK	\$2,453.95
Oct-19	CALIBRATE PLC	\$2,878.74
	REPAIR BP 4	\$17,385.50
	REPAIR GENERATOR EXHAUST	\$3,755.30
	GENERATOR RENTAL	\$9,026.56
	PRESSURE WASH AND CLEAN	\$3,244.13
Sep-22	REPAIRED THE GATE	\$3,003.00
	TOTAL	\$268,189.36

	WATER PLANT #2			
REPAIR	REPAIR			
DATE	DESCRIPTION	COST		
	REPLACED BOOSTER PUMP 2 BREAKER	\$5,977.91		
	REPLACED WELL MOTOR	\$32,302.60		
	REPAIRED WELL METER	\$4,364.80		
	REPAIRED BOOSTER PUMP MOTOR 1	\$4,199.53		
	REPLACED GENERATOR TRANSFER SWITCH			
	REPAIRED BP MOTOR 3	\$5,696.21		
	REINSTALLED BP MOTOR 1	\$3,631.57		
	VACTORED AND CLEANED GST	\$3,995.07		
	PUCHASED CONTROL TRANSFORMER	\$4,790.72		
	REPLACED BOOSTER PUMP 3 STARTER	\$4,232.10		
	REPLACED BP MOTOR 1	\$5,992.59		
	REPAIR BP2	\$5,041.69		
	REPLACED 12" GATE VALVE	\$3,749.19		
	PURCHASED AIR RELEASE VALVE	\$2,490.40		
Mar-19	GLEANED GST 2	\$4,950.00		
Jun-19	REPLACED BLEACH PUMP	\$2,400.00		
Jul-19	INSTALLED BACKUP BLEACH PUMP	\$2,400.00		
Feb-20	REPAIR AIR RELEASE VALVE	\$3,462.13		
Mar-20	INSTALL SURGE PROTECTION	\$2,964.07		
Mar-20	REPLACED GST LEVEL GAUGE	\$3,365.61		
Sep-21	REPLACED GATE VALVE BOLTS BP2	\$2,066.60		
Apr-22	REPLACED BOOSTER PUMP 2	\$34,199.04		
May-22	REPLACED AIR RELEASE VALVE	\$6,532.09		
Aug-22	REPAIRED GENERATOR	\$2,701.60		
	TOTAL	\$169,568.79		

LIFT STATION #1		
REPAIR DATE	DESCRIPTION	COST
Apr-16 DERAGGE		\$2,080.85
Jul-16 CLEANED	LIFT STATION	\$28,429.56
Jun-16 PURCHAS		\$85,987.55
	D BREAKERS AND OVERLOADS	\$6,292.44
	LIFT STATION AFTER HURRICANE	\$9,682.83
Sep-17 REPLACE Oct-18 CLEANED		\$2,133.56 \$5,459.65
Oct-18 INSTALLE	D CONTROL PANEL EXHAUST FAN	\$2,303.94
Nov-18 REPAIRED	RAILS	\$2,661.12
Nov-18 INSTALLE	D SOFT START	\$2,792.44
Jan-19 REPAIRED	LIFT PUMP 2	\$17,500.5
Apr-19 REPAIRED	DLP 1	\$18,168.47
May-19 CLEANED	GREASE FROM LIFT STATION	\$25,808.13
Aug-19 REMOVE		\$1,278.6
Aug-19 CLEANED	GREASE FROM LIFT STATION	\$13,191.49
Aug-19 REPLACE		\$1,722.82
	LP2 CHECK VALVE	\$2,761.3
Dec-19 ADDITION		\$6,068.09
	ED/INSTALLED MIXERS	\$22,241.9
Aug-20 REPAIRED		\$24,109.3
	D RENTAL GENERATOR	\$10,441.8
Nov-20 CLEANED		\$8,764.3
Apr-21 GENERAT		\$15,552.9
May-21 GENERAT		\$8,023.4
Jun-21 GENERAT		\$3,285.3
Mar-21 GENERAT		\$8,023.4
Jul-21 INSTALLE		\$5,473.6
Jul-21 CLEANED		\$9,270.7
Aug-21 GENERAT		\$8,023.40
	AND REPAIRED GUIDE RAILS	\$2,750.00
Sep-21 GENERAT		\$4,217.9
Sep-21 CLEANED		\$6,050.84
	D CHECK VALVE 1	\$5,678.5
Oct-21 GENERAT		\$4,217.96
Nov-21 GENERAT		\$2,367.19
Nov-21 REBUILT ( Oct-21 GENERAT		\$33,643.72
Mar-22 PURCHAS		\$4,011.70 \$6,628.60
Jul-22 PURCHAS		\$2,899.34
Jun-22 CLEANED		\$8,849.39
TOTAL		\$438,849.10

	LIFT STATION #2	
REPAIR DATE	DESCRIPTION	COST
Apr-18 REPL	ACED ATS	\$5,081.63
Jun-18 REPL	ACED LP3	\$12,164.02
Jun-18 CLEANED LIFT STATION		\$2,246.24
Sep-18 REPLACED GENERATOR		\$37,950.00
May-19 CLEA	NED LIFT STATION	\$2,020.88
Mar-22 REPL	ACED HYDRO RANGER	\$3,583.75
TOTA	L	\$57,441.89

	LIFT STATION #3	
REPAIR		
	DESCRIPTION IRED LP1	COST \$5,357.65 \$5,081.63 \$37,950.00 \$8,500.00

	WATER LINE REPAIRS	
REPAIR DATE	ADDRESS	соѕт
Jun-15	8627 PINES PLACE - C 21222 ATASCOCITA PLACE - I	\$4,328.75 \$2,135.64
Jun-15	PINE ECHO; PINE SHORES - C KINGS RIVER; ATASCOCITA SHORES - I	\$4,643.85 \$2,467.00
Jun-15	7803 LAKE MIST - C 20422 PERRYOAK - C 8203 MAGNOLIA GLEN - I	\$57,350.34 \$3,480.62 \$2,861.71
Jun-15	20315 ARROW COVE - C PINE ECHO; PINE SHORES - I	\$3,915.68 \$3,967.68
Jul-15 Jul-15	20339 ATASCOCITA SHORES - C CLEANED AND OPERATED VALVES	\$6,434.08 \$10,293.06
Sep-15	8406 ATASCOCITA LAKE WAY - C 7903 DEATON - C	\$2,491.30 \$2,727.43
Oct-15	7710 HURST FOREST - C 20510 SUNNY SHORES - C 20206 ATASCOCITA LAKE	\$4,325.73 \$3,199.05 \$1,366.75
Oct-15	8334 BUNKER BEND - C 20543 ATASCOCITA SHORES - C	\$7,911.10 \$3,394.63
Oct-15	8723 PINES PLACE - C 20506 ATASCOCITA SHORES - C	\$3,747.85 \$3,661.83
Oct-15	20310 SPOONWOOD - C 8331 LAUREL LEAF - C	\$11,368.97 \$3,068.52
Oct-15	6300 FM 1960 EAST 20319 ATASCOCITA SHORES	\$5,442.06 \$9,045.70 \$12,269.95
Nov-15	8022 TWELFTH FAIRWAY - C 20407 SUNNY SHORES - C 19523 AUTUMN CREEK - C	\$2,556.33 \$5,227.53
Oct-15	19607 AUTUMN CREEK - C 20006 LEGEND OAK - C	\$2,661.06 \$4,049.35
Nov-15	20339 ALLEGRO SHORES - C 20014 EIGHTEENTH FAIRWAY - I	\$4,935.76 \$6,256.40
Dec-15	20115 ATASCOCITA SHORES - I 8007 SEVENTEENTH GREEN - I	\$4,903.00 \$2,083.81
Feb-16	8602 PINE SHORES - I 20510 RIVERSIDE PINES - C	\$2,102.09 \$6,046.17
Nov-15	8003 HURST FOREST - C 20010 EIGHTEENTH FAIRWAY - I	\$4,834.19 \$3,280.48
Jan-16	19511 SWEETGUM FOREST - C 8014 PINE CUP - I	\$2,225.98 \$2,097.78 \$2,444.82
Jan-16	8300 FM 1960 EAST - C 8007 SEVENTEENTH GREEN - C 19619 GAMBLE OAK - C	\$2,444.82 \$2,936.31 \$3,442.58
Mar-16	20315A SUNNY SHORES - C ATASCA OAKS FV - C	\$3,048.30 \$2,986.82
May-16	20323 ATASCOCITA SHORES - C 20003 PINEHURST PLACE - C	\$3,146.90 \$8,421.19
Jun-16	8202 ARROW COVE - C 7807 CHERRY PLACE CT - I	\$5,925.15 \$2,037.52
May-16 Jul-16	7815 LAKE MIST COURT - I 8015 SEVENTEENTH GREEN - C	\$6,193.83 \$2,039.37
Jul-16	19623 AUTUMN CREEK - C 19507 AUTUMN CREEK - C	\$7,138.91 \$2,703.02
Sep-16	20347 ACAPULCO COVE - C 8523 PINES PLACE - C	\$3,782.50 \$3,078.73
Oct-16	20103 MAGNOLIA BEND - C 6725 ATASCOCITA ROAD - C 8010 TWELFTH FAIRWAY - C	\$3,567.03 \$3,655.78 \$3,400.30
Nov-16	8111 PINE GREEN - C 19918 SWEETGUM FOREST - C	\$2,094.02 \$2,748.21
Nov-16	6626 FM 1960 EAST - C 7910 SEVENTEENTH GREEN - C	\$3,515.75 \$4,720.61
Dec-16	20331 ACAPULCO COVE - C 20342 ALLEGRO SHORES - C	\$4,653.77 \$4,723.76
Feb-17	7501 FM 1960 EAST - C 20006 LUCIA - I	\$23,597.73 \$2,046.02
Jan-17	8319 LAUREL LEAF - C 20266 IVY POINT - C	\$4,390.59 \$2,705.39
Mar-17	20010 FAWN HOLLOW - C 8739 PINES PLACE - C 19510 SUNCOVE -C	\$2,341.45 \$6,007.08
May-17	20335 ACAPULCO COVE - I 8323 LAUREL LEAF - C	\$2,603.08 \$2,286.13 \$3,258.79
May-17	7815 Magnolia Cove Ct 8735 PINES PLACE DR - C	\$2,803.37 \$3,545.23
Jun-17 Jul-17	20411 Spoonwood Dr REPAIRED 7 COMMERCIAL METERS	\$2,153.64 \$2,794.00
Jul-17	MATERIALS FOR 16 VALVES INSTALLED INTERCONNECT VALVE	\$17,811.55 \$11,438.22
May-17	19611 PINE ECHO DR INSTALLED 16-INCH VALVE 7351 FM 1960	\$3,661.53 \$8,627.16
Jun-17	INSTALLED 16-INCH INSTA-VALVE 72151 FM 1960 INSTALLED 2' IRR SHORT TAP AND METER	\$37,291.88 \$3,000.00
Sep-17	8323 REBAWOOD - C 8026 SEVENTEENTH GREEN - I 7807 CHERRY PLACE CT - C	\$10,216.71 \$2,266.92
May-17	7807 CHERRY PLACE CT - C 8619 PINES PLACE - C 19611 PINE ECHO - C	\$9,872.10 \$2,353.85 \$7,316.28
Jul-17	8300 FM 1960 METER 8610 TIMBER VIEW - C	\$9,362.10 \$2,079.00
Oct-17 Oct-17	8410 BUNKER BEND - C 8030 TWELFTH FAIRWAY - C	\$2,578.62 \$3,143.95
Nov-17	20430 PERRYOAK-C 8423 REBAWOOD - C	\$8,210.09 \$4,573.32
Oct-17 Dec-17	8723 PINES PLACE - C 20419 ATASCOCITA SHORES	\$2,539.85 \$2,359.29
Jan-18	8010 REBAWOOD - C 20015 LEGEND OAKS - C	\$3,666.96 \$1,313.40
Feb-18 Feb-18	8118 PINE GREEN - C 8603 SUMMIT PINES - C 8726 TIMBER VIEW - C	\$3,106.23 \$2,019.63
Mar-18	8726 TIMBER VIEW - C 8338 ATASCOCITA LAKE WAY - C 8214 SHOREGROVE - C	\$2,375.25 \$4,431.94 \$8.804.99
Apr-18	8019 REBAWOOD - C 20419 SPOONWOOD - C	\$2,935.94 \$3,145.69
Apr-18	7814 TWELFTH FAIRWAY - C 8014 PINE CUP - C	\$4,227.35 \$3,541.21
May-18	19520 PINEHURST TRAIL - C ATASCA OAKS;FM 1960-C	\$6,334.31 \$3,150.28
Mar-18 Jun-18	8731 PINES PLACE - C 20007 PINEHURST BEND - I	\$3,431.57 \$2,164.48
Jun-18 Apr-18	8710 FM 1960 20503 ATASCOCITA SHORES - C	\$4,686.21 \$6,436.23
Jul-18	20019 SWEETGUM FOREST - I 8739 PINES PLACE - C	\$3,458.34 \$7,779.47
Aug-18	20228 SUNNY SHORES - C 7806 PINE GREEN - C	\$4,672.74 \$2,125.90
Aug-18	ATASCOCITA SHORES 8306 BUNKER BEND - C 20015 LEGEN OAKS - C	\$12,704.48 \$2,266.60 \$2,579.92
Sep-18	20015 LEGEN OAKS - C 8222 AMBER COVE - C 20327 ACAPULCO COVE - C	\$4,297.22 \$4,867.77
Sep-18	8203 AMBER COVE - C 8519 REBAWOOD - C	\$3,181.84 \$4,589.81
Oct-18	20330 ATASCOCITA SHORES - I 20320 ATSCOCITA SHORES - C	\$5,149.74 \$5,654.12
	TOTAL	\$659,898.93

	19511 SHOREVIEW - I 7806 BEAVER LAKE - C	\$2,347.55 \$3,399.42
Jan-19	20515 RIVERSIDE PINES - C	\$2,197.77
Apr-19	8510 PINES PLACE - C 8343 ATASCOCITA LAKE WAY - I KINGS PARKWAY;FM 1960	\$2,932.66 \$5,779.41
Apr-19 May-19	KINGS PARKWAY;FM 1960 8303 ACAPULCO COVE - I	\$4,448.37 \$2,789.52
May-19	8346 ATASCOCITA LAKE WAY - C DISTRICT AREA - METER TESTING	\$4,363.14
Jun-19	7711 PINE CUP -C	\$12,111.00 \$3,314.00
	8019 SEVENTEENTH GREEN - C 20007 EIGHTEENTH FAIRWAY - I	\$8,023.69 \$2,741.94
Jun-19	8307 LAUREL LEAF - I 7525 FM 1960 - I	\$2,899.79 \$2,832.29
Jul-19	8419 PINE SHORES - C	\$5,084.61
	KINGS PARKWAY FV - C 8742 TIMBER VIEW - C	\$2,641.50 \$10,641.36
Sep-19	8603 PINES PLACE - C 8514 PINES PLACE - C	\$5,173.78 \$4,298.80
Oct-19	8026 TWEFLTH FAIRWAY - C	\$4,164.82
Oct-19	SUNNY SHORES - C PINE ECHO - C	\$2,476.59 \$2,893.00
Nov-19	PINES PLACE - C 7011 FM 1960 - C	\$27,052.51 \$8,828.37
Dec-19	19514 SANDY SHORE - C 20914 ATASCOCITA POINT - C	\$3,340.57 \$4,932.70
Dec-19	20123 SUNN Y SHORES - C	\$4,088.15
	8423 ATSCOCITA LAKE WAY - C 20415 WOODSONG - I	\$3,494.87 \$2,375.39
Jan-20 Jan-20	8727 PINES PLACE - I 7503 KINGS RIVER - C	\$4,031.01 \$3,475.19
Jan-20	7702 PINEHURST SHADOW - C	\$5,211.67
Feb-20	8015 SEVENTEENTH GREEN - C 19503 ATASCOCITA SHORES - I	\$8,899.16 \$3,740.17
	8318 BUNKER BEND - C 20266 IVY POINT - C	\$3,834.88 \$3,246.32
	8727 PINES PLACE - C 20220 ATASCOCITA SHORES - C	\$5,074.19 \$2,887.00
Mar-20	8503 PINES PLACE - c	\$3,289.96
May-20	8114 PINE GREEN - c 7811 TAMARRON COURT - C	\$3,466.05 \$8,874.93
May-20	19510 SWEETGUM FOREST - C 8707 PINES PLACE - I	\$3,317.36 \$2,152.24
May-20	20119 ATASCOCITA SHORES - I 20080 SUNNY SHORES - C	\$3,768.72
Jul-20	20246 ATASCOCITA LAKE - C	\$3,083.68 \$3,052.98
Aug-20	19710 SWEET FOREST - I 21102 ATASCOCITA PINES - C	\$3,219.16 \$3,048.76
Aug-20	20510 RIVERSIDE PINES - C 8007 TWELFTH FAIRWAY - C	\$2,261.27 \$3,812.63
Aug-20	19298 W LAKE HOUSTON - I	\$3,330.52
Sep-20	20510 PERRYOAK - C 20338 ATASCOCITA SHORES - C	\$6,813.24 \$9,314.38
	FM 1960 20518 FOREST STREAM - C	\$5,203.91 \$9,852.50
Sep-20	8338 BUNKER BEND - I 19818 SWEETGUM FOREST - C	\$2,255.06 \$4,106.41
Oct-20	8003 SEVENTEENTH GREEN - C	\$4,457.91
	8002 TWELFTH FAIRWAY - I 8300 FM 1960 - C	\$2,493.66 \$2,290.03
	FM 1960 8311 ATASCOCITA LAKE - I	\$18,984.35 \$3,494.13
Dec-20	20319 SPOONWOOD - I	\$2,915.18
Feb-21	20110 ATASCOCITA LAKE - I 8722 TIMBER VIEW - C	\$2,994.38 \$4,492.50
Mar-21 Mar-21	7625 FM 1960 E - I 7710 LAGO VISTA - I	\$3,101.73 \$3,425.63
Mar-21	8215 AMBER COVE - C 19240 W LAKE HOUSTON	\$4,616.04 \$2,836.16
Apr-21	7214 FM 1960	\$6,558.36
Feb-21	FM 1960 8019 SEVENTEENTH GREEN - C	\$15,726.20 \$5,775.22
May-21 May-21	19211 W LAKE HOUSTON 7501 FM 1960 7711 LAGO VISTA - C	\$10,233.38 \$4,346.71
Jul-21	7711 LAGO VISTA - C 20214 ATASCOCITA LAKE - I	\$3,852.26
Aug-21	6924 FM 1960 C	\$3,337.85 \$5,161.89
May-21	6721 FM 1960 - C 7811 LAKE MIST - C	\$3,075.58 \$24,526.57
Oct-21	19300 W LAKE HOUSTON - C	\$5,678.55 \$4,143.90
Oct-21	19911 SWEETGUM FORET - C 7927 FM 1960 EAST - C 7811 FM 1960 EAST - C	\$4,477.16
Nov-21	KROGER - INSTALL VALVE	\$5,720.81 \$17,056.33
Jan-22 Jan-22	8306 BUNKER BEND - I 20015 SWEETGUM FOREST - C	\$2,877.33 \$4,541.02
Jan-22	20246 ATASCOCITA LAKE - I	\$20,955.95
Feb-22	8323 LAUREL LEAF - I 20246 ATASCOCITA LAKE - I	\$4,076.94 \$6,328.69
Feb-22 Feb-22	7927 FM 1960 EAST - C 20515 RIVERSIDE PINES - I	\$1,655.06 \$1,250.47
Mar-22	8538 ATASCOCITA LAKE - C 8514 FM 1960 EAST - C	\$7,622.45 \$9,852.67
Mar-22	20007 ATASCA VILLAS - C	\$5,805.67
	6811 ATASCOCITA ROAD - I 20010 EIGHTEENTH FAIRWAY - I	\$3,559.63 \$2,332.24
Apr-22 Mar-22	7435 FM 1960 EAST 20403 WOODSONG COURT - I	\$3,796.83 \$6,496.32
Apr-22	8001 FM 1960	\$3,636.70
Apr-22	20927 ATASCOCITA POINT - I 19511 SANDY SHORE - C	\$2,580.40 \$9,293.63
Apr-22	20319 ATASCOCITA SHORE - C 8107 REBAWOOD - C	\$8,825.99 \$5,303.41
May-22 May-22	7603 KINGS RIVER CIRLE - I 8134 TWELFTH FAIRWAY - C	\$3,145.59 \$7,593.80
Jun-22	20004 PINEHURST BEND - I 8411 FM 1960 - C	\$3,075.90
Jun-22	8751 FM 1960 - C	\$10,187.16 \$10,013.35
Aug-22	8406 ATASCOCITA LAKE WAY - C 7914 TWELFTH FAIRWAY - I	\$6,765.95 \$2,174.74
	8006 FM 1960 - C 21010 KINGS RIVER PT - I	\$8,048.30 \$3,230.46
Sep-22	19615 HURSTWOOD - I	\$2,430.09
эер-22	8009 FM 1960 - i	\$4,202.40

TOTAL \$1,283,621.46

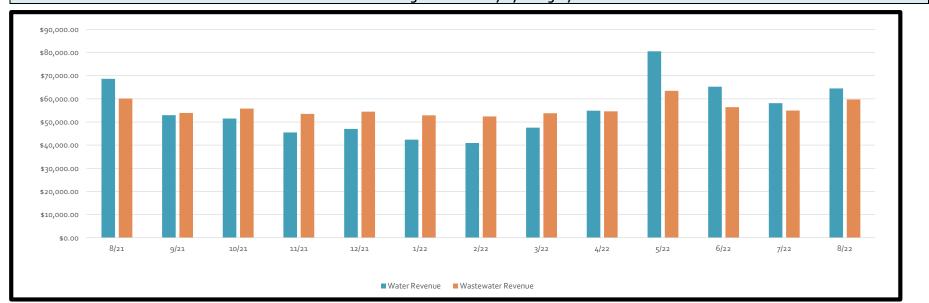
	SEWER LINE REPAIRS	
REPAIR		
DATE	ADDRESS	COST
Apr-15 19703 FAI	RWAY ISLAND - C	\$2,860.0
Jun-15 20019 SW	EETGUM FOREST - C	\$4,083.2
Jun-15 7803 LAK	E MIST - C	\$3,085.0
Oct-15 GOLF CO	URSE STORM LINE	\$9,459.6
Nov-15 20314 ALI	EGRO SHORES - C	\$5,720.3
Nov-15 20511 PE		\$3,025.0
Oct-15 8307 REB	AWOOD - C	\$8,307.7
Nov-15 8218 AMB	ER COVE - I	\$2,731.4
Dec-15 20014 EIG	HTEENTH FAIRWAY - C	\$37,580.5
	HTEENTH FAIRWAY - C	\$3,200.8
Jun-16 LIFT STAT		\$2,453.9
	SED 18" CHECK VALVE	\$14,522.3
Jun-16 8307 REB	AWOOD - I	\$3,090.5
Jul-16 7907 PINE	GREEN - I	\$2,223.1
Jul-16 GIS Surve	y	\$5,780.0
Aug-16 GIS Surve	y	\$7,760.0
Sep-16 GIS Surve	y	\$2,760.0
Jan-17 8314 BUN	KER BEND - C	\$3,502.4
Jan-17 20303 SP	DONWOOD - C	\$2,626.8
Feb-17 19706 FAI	RWAY ISLAND - C	\$4,876.6
Mar-17 20303 SP	OONWOOD - I	\$2,531.2
Feb-17 8314 BUN	KER BEND - C	\$2,750.0
Feb-17 20102 ATA	ASCOCITA SHORES - C	\$2,750.0
May-17 20303 SP	DONWOOD - C	\$2,026.2
Aug-17 21219 KIN	IGS RIVER POINT	\$6,100.0
Aug-17 21219 KIN		\$4,535.5
Dec-17 8318 BUN	KER BEND	\$38,222.1
May-18 8731 PINE		\$9,578.1
Aug-18 8743 PINE		\$5,679.0
Jan-19 SUNNY SI	HORES	\$7,579.1
	IGS RIVER POINT	\$8,863.2
	HORES;COUNTRY CLUB	\$59,876.3
Jun-19 COUNTRY		\$6,291.9
	FAIRWAY;FAIRWAY ISLAND	\$4,988.5
	AREA - TV STORM LINES	\$3,834.3
	S PLACE - SEWER MAIN	\$68,934.4
Nov-19 7927 FM 1		\$4,380.7
Oct-20 8338 BUN		\$2,735.1
Dec-20 8006 FM 1		\$3,698.9
Jan-21 8415 PINE		\$4,245.4
Jan-21 20402 PE		\$4,371.3
Mar-21 8730 TIME		\$3,310.6
Mar-21 7625 FM 1		\$14,305.9
Feb-22 7903 PINE	: GREEN - C	\$7,069.2
TOTAL		\$408,307.3



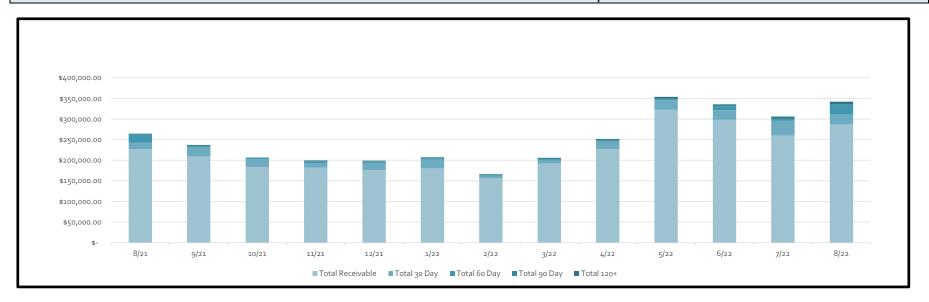
### **Billing Summary**

Description	Sep-21	Sep-22
Number of Accounts Billed	1926	1944
Avg Water Use for Accounts Billed in gallon	15,162	18 <b>,</b> 050
Total Billed	\$ 206,340	\$ 264 <b>,</b> 244
Total Aged Receivables	\$ 20,700	\$ 22,981
Total Receivables	\$ 227,040	\$ 287 <b>,</b> 225

### 12 Billing Month History by Category



### 12 Month Accounts Receivable and Collections Report



Date	Total Receivable	Total 30 Day	Total 6o Day	Total 90 Day	Total 120+
8/21	\$ 227,040.36	\$ 16,192.74	\$ 19,280.12	\$ 531.45	\$ 1,401.04
9/21	\$ 209,399.57	\$ 21,150.49	\$ 3,748.33	\$ 1,637.04	\$ 945.19
10/21	\$ 183,740.97	\$ 18,647.17	\$ 3,159.68	\$ 565.85	\$ 815.29
11/21	\$ 181,941.06	\$ 11,037.50	\$ 4,643.37	\$ 812.90	\$ 1,256.31
12/21	\$ 176,598.20	\$ 16,948.01	\$ 3,156.66	\$ 1,108.38	\$ 1,020.46
1/22	\$ 180,421.54	\$ 21,596.49	\$ 2,986.42	\$ 740.14	\$ 1,246.80
2/22	\$ 156,160.62	\$ 6,017.91	\$ 1,750.41	\$ 1,084.32	\$ 1,536.14
3/22	\$ 192,473.63	\$ 7,205.33	\$ 3,305.18	\$ 1,000.62	\$ 2,072.28
4/22	\$ 226,969.93	\$ 17,952.56	\$ 2,588.04	\$ 2,089.32	\$ 2,296.91
5/22	\$ 323,344.07	\$ 22,216.59	\$ 2,849.37	\$ 1,600.40	\$ 3,740.43
6/22	\$ 298,018.91	\$ 23,393.81	\$ 9,693.69	\$ 1,869.64	\$ 2,623.96
7/22	\$ 260,407.34	\$ 36,144.76	\$ 3,347.07	\$ 3,858.11	\$ 2,373.06
8/22	\$ 287,224.72	\$ 24,032.20	\$ 23,078.89	\$ 2,203.78	\$ 5,816.61

Board Consideration Collections \$0.00	
Delinquent Letters Mailed 91	9/2/2022
Delinquent Tags Hung 45	9/21/2022
Disconnects for Non Payment 11	9/27/2022



### Water Production and Quality

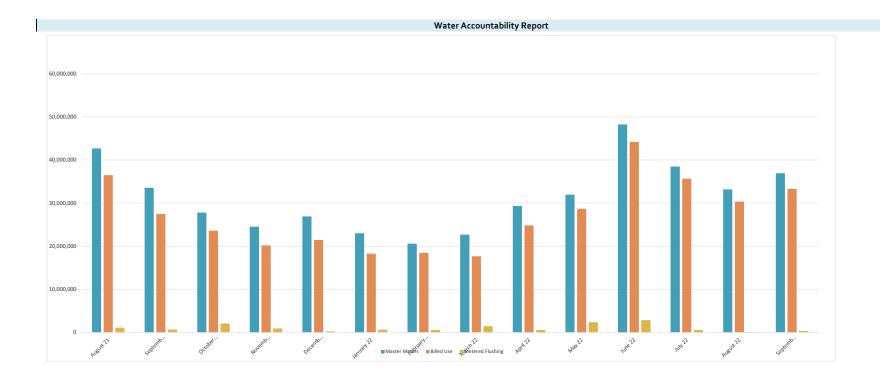
### Water Quality Report -Disinfection Monitoring

Current Annual Avg

2.16

Date	CL2 Avg
Aug-21	1.92
Sep-21	1.64
Oct-21	1.67
Nov-21	2.07
Dec-21	2.34
Jan-22	2.63
Feb-22	2.37
Mar-22	2.87
Apr-22	2.22
May-22	2.29
Jun-22	2.21
Jul-22	2.12
Aug-22	1.76





							ccoontability ites	701 C 1 115 CO 11 CO 1				
Month	Read Date	Number of Connections	Calendar Month Pumped	Master Meters	Billed Use	Master Meters - Billed Use,	Master Meters - Billed Use / Billed Use, %	Metered Flushing	Gal.s Loss (-)	Accounted For %	Non Metered Water	
Aug-21	8/30/21	1947	42,426,000	42,668,000	36,488,000	6,180,000	14.48%	1,105,500	5,074,500	88%		
Sep-21	9/29/21	1945	34,140,000	33,531,000	27,458,000	6,073,000	18.11%	688,225	5,384,775	84%		
Oct-21	10/27/21	1945	31,172,000	27,776,000	23,591,000	4,185,000	15.07%	2,040,800	2,144,200	92%		
Nov-21	11/24/21	1946	26,790,000	24,519,000	20,170,000	4,349,000	17.74%	893,000	3,456,000	86%		*Begin Metered Flushing
Dec-21	12/27/21	1946	26,732,000	26,884,000	21,437,000	5,447,000	20.26%	239,250	3,389,750	87%	1,818,000	
Jan-22	1/26/22	1946	23,944,000	22,984,000	18,237,000	4,747,000	20.65%	656,000	3,531,250	85%	559,750	
Feb-22	2/24/22	1948	20,956,000	20,571,000	18,438,000	2,133,000	10.37%	546,500	592,000	97%	994,500	
Mar-22	3/25/22	1949	26,148,000	22,649,000	17,654,000	4,995,000	22.05%	1,406,750	1,733,200	92%	1,855,050	
Apr-22	4/26/22	1950	29,282,000	29,342,000	24,799,000	4,543,000	15.48%	540,000	3,349,500	89%	653,500	*Added 479,000 to billed for 132-01993-00
May-22	5/26/22	1950	35,163,000	31,947,000	28,667,000	3,280,000	10.27%	2,349,000	829,000	97%	102,000	
Jun-22	6/28/22	1950	46,051,000	48,228,000	44,177,000	4,051,000	8.40%	2,817,000	1,216,000	97%	18,000	
Jul-22	7/27/22	1950	43,068,000	38,476,000	35,668,000	2,808,000	7.30%	549,000	(129,500)	100%	2,388,500	*Sold 60,000 gals to HC151 on 07/17/2022
Aug-22	8/24/22	1951	35,237,000	33,154,000	30,345,000	2,809,000	8.47%	46,500	2,529,500	92%	233,000	
Sep-22	9/27/22	1953	36,320,000	36,928,000	33,285,000	3,643,000	9.87%	324,000	3,316,750	91%	2,250	
			•					·-	·-			-

### HC 132 Pymts for 5/1/21 - 5/31/21

Web - CC									
226	140	CC Instapay 34	IVR - CC 39	Web - Eck 89	Instapay - Eck 8	Bank ACH 456	IVR - Eck	Uscan 377	Ureceivable 371
		J.	33		HC 132 Pymts	for 6/1/21 - 6/30/2	Total Pa		180
Web - CC 235	CC ACH	C Instapa	IVR - CC 46	Web - Eck	Instapay - Eck	Bank ACH 450	IVR - Eck	Uscan 381	Ureceivable 353
-33	-45	30	40		2 Pymts for 7/:		Total Pa		179
Web - CC	CC ACH	C Instapa	IVR - CC		Instapay - Eck	Bank ACH	IVR - Eck	Uscan	Ureceivable
232	159	31	41	89 HC 13	6 2 Pymts for 8/:	453	49 Total Pa	396 yments	365 182
Web - CC	CC ACH	C Instapa	IVR - CC		Instapay - Eck		IVR - Eck	Uscan	Ureceivable
226	155	28	43	85 HC 13	10 2 Pymts for 9/:	460 1/21 - 9/30/21	50 Total Pa	393 yments	367
Web - CC 246	CC ACH	C Instapay	IVR - CC	Web - Eck	Instapay - Eck	Bank ACH 462	IVR - Eck 49	Uscan 374	Ureceivable
		,			Pymts for 10/:		Total Pa		185
Web - CC	CC ACH	C Instapa	IVR - CC		Instapay - Eck		IVR - Eck	Uscan	Ureceivable
226	156	24	41	86	7	457	62	373	358
				HC 132	Pymts for 11/:	1/21 - 11/30/21	Total Pa	yments	179
Web - CC 238	160	C Instapa	IVR - CC	Web - Eck 95	Instapay - Eck 7	Bank ACH 455	IVR - Eck	Uscan 382	Ureceivable 363
				HC 132	Pymts for 12/:	1/21 - 12/31/21	Total Pa	yments	181
Web - CC 236	CC ACH	CC Instapay	IVR - CC 38	Web - Eck	Instapay - Eck 7	Bank ACH 469	IVR - Eck 45	Uscan 383	Ureceivable 352
				HC 13	2 Pymts for 1/2	1/22 - 1/31/22	Total Pa	yments	179
Web - CC 245	257	CC Instapa	IVR - CC 36	Web - Eck	Instapay - Eck	Bank ACH 476	IVR - Eck	Uscan 344	Ureceivable
				HC 13	2 Pymts for 2/1		Total Pa		179
Web - CC 236	CC ACH	C Instapay	IVR - CC	Web - Eck	Instapay - Eck	Bank ACH	IVR - Eck	Uscan 372	Ureceivable 350
			34		2 Pymts for 3/:		Total Pa		180
Web - CC	257	C Instapa	IVR - CC	Web - Eck	Instapay - Eck	Bank ACH 483	IVR - Eck	Uscan 393	Ureceivable
			·	HC 13	- D		Total Pa		185
					2 Pymts for 4/1	422 - 4/30/22			
Web - CC	CC ACH	C Instapa	IVR - CC	Web - Eck	Instapay - Eck	Bank ACH	IVR - Eck	Uscan	
Web - CC 225	161	C Instapay	IVR - CC 31	Web - Eck 88		Bank ACH 484	IVR - Eck 48 Total Pa	349	343
225 Web - CC	161	31 C Instapa	IVR - CC 31 IVR - CC 26	Web - Eck 88 HC 13	Instapay - Eck 6	Bank ACH 484 1/22 - 5/31/22 Bank ACH	48 Total Pa	349 yments Uscan	343 176 Ureceivable
225	161	31	31 IVR - CC	Web - Eck 88 HC 13 Web - Eck 85	Instapay - Eck 6 2 Pymts for 5/:	Bank ACH 484 1/22 - 5/31/22 Bank ACH 490	48 Total Pa	349 yments Uscan 361	343 176 Ureceivable 342
225 Web - CC	161 CC ACH 164	31 C Instapa	31 IVR - CC	Web - Eck   85   HC 13	Instapay - Eck 6 2 Pymts for 5/: Instapay - Eck 9	Bank ACH 484  484  4/22 - 5/31/22  Bank ACH 490	48 Total Pa	349 yments Uscan 361	343 176 Ureceivable 342
225 Web - CC 231	CC ACH	C Instapa 39	J1  IVR - CC  26	Web - Eck   88	Instapay - Eck 6 2 Pymts for 5/2 Instapay - Eck 9 2 Pymts for 6/2 Instapay - Eck	Bank ACH 484  484  Bank ACH 490  490  Bank ACH 490  Bank ACH 490	48 Total Pa  IVR - Eck 49 Total Pa	yments  Uscan 361  yments  Uscan 333	343 176 Ureceivable 342 179 Ureceivable 359
225  Web - CC 231  Web - CC 252	161  CC ACH 164  CC ACH 161	31  C Instapa 39  C Instapa 44	31  IVR - CC 26  IVR - CC 48	Web - Eck   88	Instapay - Eck  2 Pymts for 5/2 Instapay - Eck  9 2 Pymts for 6/2 Instapay - Eck  6 2 Pymts for 7/2 Instapay - Eck	Bank ACH 484  1/22 - 5/31/22  Bank ACH 490  1/22 - 6/30/22  Bank ACH 492  1/22 - 7/31/22  Bank ACH	48 Total Pa  IVR - Eck 49 Total Pa  IVR - Eck 50 Total Pa	yments Uscan 361 yments Uscan 333 yments	176  Ureceivable 342 179  Ureceivable 359 185
225 Web - CC 231 Web - CC 252	CC ACH 164	C Instapa 39 C Instapa 44	31 IVR - CC 26 IVR - CC 48	Web - Eck   88	Instapay - Eck 6 2 Pymts for 5/: 9 2 Pymts for 6/: 9 2 Pymts for 6/: 6 2 Pymts for 7/:	Bank ACH 484  484  482 - 5/31/22  Bank ACH 490  1/22 - 6/30/22  Bank ACH 492  1/22 - 7/31/22  Bank ACH 494	48 Total Pa  IVR - Eck 49 Total Pa  IVR - Eck 50 Total Pa	yments  Uscan 361  yments  Uscan 333  yments  Uscan 336	343   176   Ureceivable   342   179   Ureceivable   359   185   Ureceivable   353   Ureceivable   353
225  Web - CC 231  Web - CC 252  Web - CC 280	CC ACH 161 169 CC ACH 169	C Instapa  C Instapa  C Instapa  44  C Instapa  C Instapa  C Instapa	31  IVR - CC 26  IVR - CC 48  IVR - CC 35	Web - Eck   88	Instapay - Eck 6 2 Pymts for 5/2 Instapay - Eck 9 2 Pymts for 6/2 Instapay - Eck 6 2 Pymts for 7/2 Instapay - Eck 10 10 10 10 10 10 10 10 10 10 10 10 10	Bank ACH 484  1/22 - 5/31/22  Bank ACH 490  1/22 - 6/30/22  Bank ACH 492  1/22 - 7/31/22  Bank ACH 492  1/22 - 8/31/22  Bank ACH Bank ACH Bank ACH	VR - Eck  VR - Eck  49  Total Pa  VR - Eck  50  Total Pa  VR - Eck  49  Total Pa	yments  Uscan 361 yments  Uscan 333 yments  Uscan 336 yments  Uscan Uscan Uscan Uscan Uscan Uscan	343 176  Ureceivable 342 179  Ureceivable 359 185  Ureceivable 353 185
Web - CC 252 Web - CC 280	CC ACH 164  CC ACH 161  CC ACH 161	C Instapa 39 C Instapa 44 C Instapa 40	31 IVR - CC 26 IVR - CC 48 IVR - CC 35	Web - Eck   85	Instapay - Eck 6 2 Pymts for 5/2 Instapay - Eck 9 2 Pymts for 6/2 Instapay - Eck 6 2 Pymts for 7/2 Instapay - Eck 2 Pymts for 7/2 2 Pymts for 8/2	Bank ACH  484  1/22 - 5/31/22  Bank ACH  490  1/22 - 6/30/22  Bank ACH  492  1/22 - 7/33/22  Bank ACH  494  494  1/22 - 8/31/22  Bank ACH  498	VR - Eck 49 Total Pa  IVR - Eck 49 Total Pa  IVR - Eck 50 Total Pa  IVR - Eck 49 Total Pa	yments Uscan 361 yments Uscan 333 yments Uscan 336 uscan 336 Uscan 336	176  Ureceivable 342 179  Ureceivable 359 185  Ureceivable 353 185  Ureceivable 358
225  Web - CC 231  Web - CC 252  Web - CC 280	CC ACH 161 169 CC ACH 169	C Instapa  C Instapa  C Instapa  44  C Instapa  C Instapa  C Instapa	31  IVR - CC 26  IVR - CC 48  IVR - CC 35	Web - Eck   88	Instapay - Eck 6 2 Pymts for 5/2 Instapay - Eck 9 2 Pymts for 6/2 Instapay - Eck 6 2 Pymts for 7/2 Instapay - Eck 20 2 Pymts for 8/2 Instapay - Eck 7	Bank ACH  484  1/22 - 5/31/22  Bank ACH  490  1/22 - 6/30/22  Bank ACH  492  1/22 - 7/33/22  Bank ACH  494  494  1/22 - 8/31/22  Bank ACH  498	VR - Eck 49 Total Pa  IVR - Eck 50 Total Pa  IVR - Eck 49 Total Pa  IVR - Eck 49 Total Pa	yments Uscan 361 yments Uscan 333 yments Uscan 336 uscan 336 Uscan 336	Ureceivable 342 179 Ureceivable 359 185 Ureceivable 353 185

Sched#	District	Asset ID	Asset Description	Asset Address	<b>Activity Code</b>	Activity Description	Interval		Next Sched
	HC132	HC132-	GREASE TRAP	6840 FM 1960 E	INGREASCO	Monthly Grease Trap	1-M	9/2/2022	11/1/2022
10044	110132	GRSTRPBUFFAL	BUFFALOWILDWINGS(LOSV	0040 T W 1300 E	M	Inspections - Commercial	1-101	3/2/2022	11/1/2022
			EGA)-						
		OSVEGA)1	BUFFALOWILDWINGS(LOSV						
1394	HC132	HC132-LS1	EGA) Harris County MUD # 132 - Lift	8411 Fm 1960 Rd	PM3MADLR	Three Month	3-M	8/15/2022	11/1/2022
			Station # 1	E		Communication & Alarm			
						System PM (Electrical)			
<u>3151</u>	HC132	HC132-LS1	Harris County MUD # 132 - Lift Station # 1	8411 Fm 1960 Rd E	PM1YIFRSRY	Annual Infrared Survey	12-M	12/20/2021	11/1/2022
			Station # 1	E		PM (Electrical) must verify work type			
<u>4673</u>	HC132	HC132-LS1	Harris County MUD # 132 - Lift	8411 Fm 1960 Rd	MTXCCCOM	Cellular Communications	1-M	9/12/2022	11/1/2022
			Station # 1	E		Monthly Service Fee			
<u>7057</u>	HC132	HC132-LS1	Harris County MUD # 132 - Lift Station # 1	8411 Fm 1960 Rd	PMLSCLEAN	Lift Station Cleanup	1-M	9/21/2022	11/1/2022
7308	HC132	HC132-LS1	Harris County MUD # 132 - Lift	8411 Fm 1960 Rd	PM1MGENI D	One Month Generator	1-M	9/21/2022	11/1/2022
1000			Station # 1	E		Load Test PM		0/21/2022	, ., _
						(Mechanical) must verify			
<u>1395</u>	HC132	HC132-LS2	Harris County MUD # 132 - Lift	7603 Kings River	PM3MADLR	Three Month	3-M	8/18/2022	11/1/2022
			Station # 2	Pt		Communication & Alarm System PM (Electrical)			
3152	HC132	HC132-LS2	Harris County MUD # 132 - Lift	7603 Kings River	PM1YIFRSRY	Annual Infrared Survey	12-M	11/17/2021	11/1/2022
			Station # 2	Pt		PM (Electrical) must			
7000	110400	110400 1 00	Hamis County MID #400 Life	7000 Kin Diver	DMANAGENILD	verify work type	4.14	0/00/0000	11/1/2022
<u>7309</u>	HC132	HC132-LS2	Harris County MUD # 132 - Lift Station # 2	7603 Kings River Pt	PM1MGENLD	One Month Generator Load Test PM	1-M	9/20/2022	11/1/2022
			Station # 2	T		(Mechanical) must verify			
<u>1396</u>	HC132	HC132-LS3	Harris County MUD # 132 - Lift	21310 Atascocita	PM3MADLR	Three Month	3-M	8/18/2022	11/1/2022
			Station # 3	Point Dr		Communication & Alarm			
2152	HC132	HC132-LS3	Harris County MUD # 132 - Lift	21310 Atascocita	PM1YIFRSRY	System PM (Electrical)	12-M	12/27/2021	11/1/2022
3133	HC 132	TC 132-L53	Station # 3	Point Dr	PIVITTIFKSKT	Annual Infrared Survey PM (Electrical) must	I∠-IVI	12/21/2021	1 1/1/2022
			otation # o	I OIII DI		verify work type			
<u>7310</u>	HC132	HC132-LS3	Harris County MUD # 132 - Lift		PM1MGENLD	One Month Generator	1-M	9/20/2022	11/1/2022
			Station # 3	Point Dr		Load Test PM			
1207	HC132	HC132-WP1	Harris County MUD # 132 -	8502 Rebawood	PM3MADLR	(Mechanical) must verify Three Month	3-M	8/19/2022	11/1/2022
1331	110132	110132-WF1	Water Plant # 1	Dr	FIVISIVIADEIX	Communication & Alarm	3-IVI	0/19/2022	11/1/2022
			Trater Flam # 1	J.		System PM (Electrical)			
<u>3154</u>	HC132	HC132-WP1	Harris County MUD # 132 -	8502 Rebawood	PM1YIFRSRY	Annual Infrared Survey	12-M	12/27/2021	11/1/2022
			Water Plant # 1	Dr		PM (Electrical) must			
4676	HC132	HC132-WP1	Harris County MUD # 132 -	8502 Rebawood	MTXCCCOM	verify work type Cellular Communications	1-M	9/12/2022	11/1/2022
1010			Water Plant # 1	Dr		Monthly Service Fee		0, 12,2022	, ., 2022
<u>7311</u>	HC132	HC132-WP1	Harris County MUD # 132 -	8502 Rebawood	PM1MGENLD	One Month Generator	1-M	9/20/2022	11/1/2022
			Water Plant # 1	Dr		Load Test PM			
1398	HC132	HC132-WP2	Harris County MUD # 132 -	19441 W Lake	PM3MADLR	(Mechanical) must verify Three Month	3-M	8/15/2022	11/1/2022
1000	110132	110102-1112	Water Plant # 2	Houston Pkwy	INSWADER	Communication & Alarm	3-W	0/13/2022	11/1/2022
				Ť		System PM (Electrical)			
<u>3155</u>	HC132	HC132-WP2	Harris County MUD # 132 -	19441 W Lake	PM1YIFRSRY	Annual Infrared Survey	12-M	12/27/2021	11/1/2022
			Water Plant # 2	Houston Pkwy		PM (Electrical) must verify work type			
7312	HC132	HC132-WP2	Harris County MUD # 132 -	19441 W Lake	PM1MGENLD	One Month Generator	1-M	9/21/2022	11/1/2022
			Water Plant # 2	Houston Pkwy		Load Test PM			
				-		(Mechanical) must verify			
<u>10316</u>	HC132	HC132-	GREASE TRAP	8740 Fm 1960 E	INGREASCO	Monthly Grease Trap	3-M	9/2/2022	12/1/2022
		GRSTRPAJSCAR WASH1	AJ'SCARWASH- AJ'SCARWASH		М	Inspections - Commercial			
10308	HC132	HC132-	GREASE TRAP ALLURENAILS	19250 W Lake	INGREASCO	Monthly Grease Trap	3-M	9/1/2022	12/1/2022
		GRSTRPALLURE		Houston Pkwy	М	Inspections - Commercial			
		NAILS3		Dom1				- /- /	
<u>10337</u>	HC132	HC132- GRSTRPAPPLEB	GREASE TRAP APPLEBEES-	6925 Fm 1960 E	INGREASCO M	Monthly Grease Trap Inspections - Commercial	3-M	9/2/2022	12/1/2022
		EES1	APPLEBEES		IVI	inspections - Commerciai			
10281	HC132	HC132-	GREASE TRAP	20114 Pinehurst	INGREASCO	Monthly Grease Trap	3-M	8/31/2022	12/1/2022
		GRSTRPATASC	ATASCOCITACOUNTRYCLUB-	Dr	M	Inspections - Commercial			
			ATASCOCITACOUNTRYCLUB						
103/10	HC132	CLUB1 HC132-	GREASE TRAP	7500 Atascocita	INGREASCO	Monthly Grease Trap	3-M	9/6/2022	12/1/2022
10040	110132	GRSTRPATASC	ATASCOCITAPLAZA-	Rd	M	Inspections - Commercial	3-W	3/0/2022	12/1/2022
		OCITAPLAZA1	ATASCOCITAPLAZA			'			
10287	HC132	HC132-	GREASE TRAP	8005 Fm 1960 E	INGREASCO	Monthly Grease Trap	3-M	8/31/2022	12/1/2022
		GRSTRPBESTD	BESTDONUTS-BESTDONUTS		М	Inspections - Commercial			
10299	HC132	ONUTS1 HC132-	GREASE TRAP BURGERKING	6944 Fm 1960 F	INGREASCO	Monthly Grease Trap	3-M	8/31/2022	12/1/2022
10200		GRSTRPBURGE	BURGERKING		M	Inspections - Commercial	J	5,51,2022	, ,,2022
		RKING1				,			
<u>10350</u>	HC132	HC132-	GREASE TRAP	8502 Fm 1960 E	INGREASCO	Monthly Grease Trap	3-M	9/2/2022	12/1/2022
		GRSTRPCAJUN	CAJUNCRAWFISH(PINEECH		М	Inspections - Commercial			
			ORETAILCENTER)- CAJUNCRAWFISH(PINEECH						
		NTFR)1	ORFTAILCENTER)						
10314	HC132	HC132-	GREASE TRAP CHEVRON-	8750 Fm 1960 E	INGREASCO	Monthly Grease Trap	3-M	9/2/2022	12/1/2022
		GRSTRPCHEVR	CHEVRON		М	Inspections - Commercial			
	l	ON1		l .	l	<u> </u>	1		

							Go Gree	n! Think befo	re you print.
Sched#	District	Asset ID	Asset Description	Asset Address	<b>Activity Code</b>	Activity Description	Interval	Last Comp	<b>Next Sched</b>
<u>10305</u>	HC132	HC132-	GREASE TRAP CHIL-FIL-A-	19220 W Lake	INGREASCO	Monthly Grease Trap	3-M	9/1/2022	12/1/2022
		GRSTRPCHIL-FIL	CHIL-FIL-A	Houston Pkwy	М	Inspections - Commercial			
10324	HC132	A1 HC132-	GREASE TRAP	7359 Fm 1960 E	INGREASCO	Monthly Grease Trap	3-M	9/1/2022	12/1/2022
10021		GRSTRPCHILIS(	CHILIS(BRINKERTEXASLP)-		M	Inspections - Commercial	·	0/1/2022	12/1/2022
		BRINKERTEXAS	CHILIS(BRINKERTEXASLP)						
		LP)1							
<u>10339</u>	HC132	HC132-	GREASE TRAP	6935 Atascocita	INGREASCO	Monthly Grease Trap	3-M	9/6/2022	12/1/2022
		GRSTRPCHRIST	CHRISTANBROTHER'SAUTO MOTIVE-	Rd	М	Inspections - Commercial			
		ANBROTHERSA UTOMOTIVE1	CHRISTANBROTHER'SAUTO						
		OTOMOTIVET	MOTIVE						
10307	HC132	HC132-	GREASE TRAP COOKIECO	19250 W Lake	INGREASCO	Monthly Grease Trap	3-M	9/1/2022	12/1/2022
		GRSTRPCOOKIE	COOKIECO.	Houston Pkwy	M	Inspections - Commercial			
40000	110400	CO2	005405 7040	Dom1	INCORE 4 000	M (1) 0 T	0.14	0/04/0000	40/4/0000
<u>10296</u>	HC132	HC132- GRSTRPCRUMB	GREASE TRAP CRUMBLECOOKIE-	7132 Fm 1960 E Bldg A	INGREASCO M	Monthly Grease Trap Inspections - Commercial	3-M	8/31/2022	12/1/2022
		LECOOKIE1	CRUMBLECOOKIE-	blug A	IVI	inspections - Commercial			
10340	HC132	HC132-	GREASE TRAP DENNY'S-	6920 Fm 1960 E	INGREASCO	Monthly Grease Trap	3-M	9/2/2022	12/1/2022
		GRSTRPDENNY	DENNY'S		М	Inspections - Commercial			
		S1							
<u>10351</u>	HC132	HC132-	GREASE TRAP	6713 FM 1960 E	INGREASCO	Monthly Grease Trap	3-M	9/6/2022	12/1/2022
		GRSTRPDIRTYJ UICYBURGER1	DIRTYJUICYBURGER-		М	Inspections - Commercial			
10301	HC132	HC132-	DIRTYJUICYBURGER GREASE TRAP EXXON-	7435 Fm 1960 E	INGREASCO	Monthly Grease Trap	3-M	9/1/2022	12/1/2022
10001	1	GRSTRPEXXON	EXXON		M	Inspections - Commercial	J	3/ 1/2022	, ,,2022
10290	HC132	HC132-	GREASE TRAP	8005 Fm 1960 E	INGREASCO	Monthly Grease Trap	3-M	8/31/2022	12/1/2022
		GRSTRPF&LHAI	F&LHAIRDESIGN-		М	Inspections - Commercial			
	110405	RDESIGN1	F&LHAIRDESIGN	0000 5	IN IOSS	M 41 C =	0.14		161111
<u>10323</u>	HC132	HC132- GRSTRPFAMOU	GREASE TRAP FAMOUSWOK FAMOUSWOK	6626 Fm 1960 E	INGREASCO	Monthly Grease Trap	3-M	9/2/2022	12/1/2022
		SWOK1	FAMOUSWOK		М	Inspections - Commercial			
10289	HC132	HC132-	GREASE TRAP	8005 Fm 1960 E	INGREASCO	Monthly Grease Trap	3-M	8/31/2022	12/1/2022
.0200			FANTASICCUTS-		M	Inspections - Commercial	·	0/01/2022	
		ICCUTS1	FANTASICCUTS			.,			
10319	HC132	HC132-	GREASE TRAP FIVEGUYS-	7405 Fm 1960 E	INGREASCO	Monthly Grease Trap	3-M	9/1/2022	12/1/2022
		GRSTRPFIVEGU	FIVEGUYS		М	Inspections - Commercial			
10244	HC132	YS1 HC132-	GREASE TRAP	6811 Atascocita	INGREASCO	Monthly Cross Tron	3-M	9/6/2022	12/1/2022
10341	IIC 132	GRSTRPGURDY	GURDY'SCARWASH-	Rd	M	Monthly Grease Trap Inspections - Commercial	3-IVI	9/6/2022	12/1/2022
		SCARWASH1	GURDY'SCARWASH	iku	IVI	inspections - Commercial			
10348	HC132	HC132-	GREASE TRAP	8010 Fm 1960 E	INGREASCO	Monthly Grease Trap	3-M	9/2/2022	12/1/2022
		GRSTRPHANDIS	HANDISTOP#81-		M	Inspections - Commercial			
		TOP#811	HANDISTOP#81						
<u>10334</u>	HC132	HC132-	GREASE TRAP	6400 Fm 1960 E	INGREASCO	Monthly Grease Trap	3-M	9/2/2022	12/1/2022
			HEARTLANDDENTAL-		М	Inspections - Commercial			
10320	HC132	ANDDENTAL1 HC132-	HEARTLANDDENTAL GREASE TRAP HEB-	7405 Fm 1960 E	INGREASCO	Monthly Grease Trap	3-M	9/1/2022	12/1/2022
10020		GRSTRPHEB1	HEB#498(STOREDELI)		M	Inspections - Commercial	·	0/1/2022	
10321	HC132	HC132-	GREASE TRAP HEB-	7405 Fm 1960 E	INGREASCO	Monthly Grease Trap	3-M	9/1/2022	12/1/2022
		GRSTRPHEB2	HEB#498(STORE)		М	Inspections - Commercial			
<u>10327</u>	HC132	HC132-	GREASE TRAP IHOP-IHOP	7353 Fm 1960 E	INGREASCO	Monthly Grease Trap	3-M	9/2/2022	12/1/2022
10202	HC132	GRSTRPIHOP1	GREASE TRAP ITALIANO'S-	8110 Fm 1960 E	INGREASCO	Inspections - Commercial	3-M	8/31/2022	12/1/2022
10283	HC132	HC132- GRSTRPITALIAN		8110 FM 1960 E	M	Monthly Grease Trap Inspections - Commercial	3-IVI	8/31/2022	12/1/2022
		OS1	ITALIANO S		IVI	inspections - Commercial			
<u>1030</u> 4	HC132	HC132-	GREASE TRAP	7417 Fm 1960 E	INGREASCO	Monthly Grease Trap	3-M	9/1/2022	12/1/2022
		GRSTRPJACKIN	JACKINTHEBOX-		M	Inspections - Commercial			
		THEBOX1	JACKINTHEBOX			-	L		
<u>10310</u>	HC132	HC132-	GREASE TRAP KROGER-	19250 W Lake	INGREASCO	Monthly Grease Trap	3-M	9/1/2022	12/1/2022
		GRSTRPKROGE	KKUGEK	Houston Pkwy	М	Inspections - Commercial			
10331	HC132	R5 HC132-	GREASE TRAP	Dom1 8001 Fm 1960 E	INGREASCO	Monthly Grease Trap	3-M	9/2/2022	12/1/2022
10001		GRSTRPKWIKKA		5551 1 III 1900 E	M	Inspections - Commercial	3 101	31212022	12/1/2022
	<u> </u>	RLUBE1	KWIKKARLUBE	<u></u>	<u> </u>			<u> </u>	
10328	HC132	HC132-	GREASE TRAP	7625 Fm 1960 E	INGREASCO	Monthly Grease Trap	3-M	9/2/2022	12/1/2022
		GRSTRPLAKEH	LAKEHOUSTONAUTOMOTIV		M	Inspections - Commercial			
		OUSTONAUTOM							
		OTIVE-	LAKEHOUSTONAUTOMOTIV						
10302	HC132	GOODYFAR1 HC132-	F-GOODYFAR GREASE TRAP	7920 Fm 1960 E	INGREASCO	Monthly Grease Trap	3-M	9/1/2022	12/1/2022
		GRSTRPLAVILLA	LAVILLAMEXICANRESTAURA		M	Inspections - Commercial		3, ., 2022	, ., _0
		MEXICANRESTA							
		URANT1	LAVILLAMEXICANRESTAURA						
10000	110400	110466	NT	7500 1:	INIODEAGGE	Manufacture =	0.14	0/04/000	40141000
<u>10292</u>	HC132	HC132-	GREASE TRAP LOSTCAJUN-	7500 Atascocita	INGREASCO	Monthly Grease Trap Inspections - Commercial	3-M	8/31/2022	12/1/2022
		GRSTRPLOSTCA JUN1	LOSTOAJUN	Rd	М	mapections - commercial			
10342	HC132	HC132-	GREASE TRAP	7215 Fm 1960 E	INGREASCO	Monthly Grease Trap	3-M	9/2/2022	12/1/2022
<u></u>	<u>-</u>	GRSTRPLUPETO			M	Inspections - Commercial			
		RTILLA1	LUPETORTILLA			·			
10315	HC132	HC132-	GREASE TRAP	8750 Fm 1960 E	INGREASCO	Monthly Grease Trap	3-M	9/2/2022	12/1/2022
		GRSTRPMANEE	MANEEVENTHAIRSALON-		М	Inspections - Commercial			
10046	HC132	VENTHAIRSALO	MANEEVENTHAIRSALON GREASE TRAP	7203 Atascocita	INGREASCO	Monthly Grease Trap	3-M	9/2/2022	12/1/2022
10346	110102	HC132- GRSTRPMARCO		Rd Rd	M	Inspections - Commercial	O-1VI	31212022	12/1/2022
		SPIZZA1	MARCO'SPIZZA						
						•	*		

0 - 1 14	District	A ID	A Dinti	Asset Address	Antivity Onda	Antivity Denovirties		n! Think befo	
Sched#	District HC132	Asset ID HC132-	Asset Description GREASE TRAP	Asset Address 6904 Fm 1960 E	Activity Code INGREASCO	Activity Description  Monthly Grease Trap	Interval 3-M	8/31/2022	Next Sched 12/1/2022
10290	110132		MCDONALD'S#7692- MCDONALD'S#7692	0304 T III 1300 L	M	Inspections - Commercial	3-IVI	0/31/2022	12/1/2022
	HC132	HC132- GRSTRPNEWOR	GREASE TRAP NEWORLEANSSEAFOOD- NEWORLEANSSEAFOOD	8005 Fm 1960 E	INGREASCO M	Monthly Grease Trap Inspections - Commercial	3-M	8/31/2022	12/1/2022
<u>10303</u>	HC132	HC132- GRSTRPOAKFO RESTELEMENTA RYSCHOOL1	GREASE TRAP OAKFORESTELEMENTARYS CHOOL- OAKFORESTELEMENTARYS CHOOL	6400 Kingwood Glen Dr	INGREASCO M	Monthly Grease Trap Inspections - Commercial	3-M	9/6/2022	12/1/2022
<u>10294</u>	HC132	HC132- GRSTRPONTHE ROX- BARANDGRILL1	GREASE TRAP ONTHEROX- BARANDGRILL-ONTHEROX- BARANDGRILL	7500 Atascocita Rd	INGREASCO M	Monthly Grease Trap Inspections - Commercial	3-M	8/31/2022	12/1/2022
<u>10311</u>	HC132	HC132- GRSTRPPAPAJO HNS6	GREASE TRAP PAPAJOHNS- PAPAJOHNS	19250 W Lake Houston Pkwy Dom1	INGREASCO M	Monthly Grease Trap Inspections - Commercial	3-M	9/1/2022	12/1/2022
	HC132	HC132-	GREASE TRAP PETER&LISASALON- PETER&LISASALON	8110 Fm 1960 E	INGREASCO M	Monthly Grease Trap Inspections - Commercial	3-M	8/31/2022	12/1/2022
	HC132	HC132- GRSTRPPIZZAH UT1	GREASE TRAP PIZZAHUT- PIZZAHUT	6400 Fm 1960 E	INGREASCO M	Monthly Grease Trap Inspections - Commercial	3-M	9/2/2022	12/1/2022
<u>10295</u>	HC132	HC132- GRSTRPPOTBEL LYS1	GREASE TRAP POTBELLYS- POTBELLYS	7132 Fm 1960 E Bldg A	INGREASCO M	Monthly Grease Trap Inspections - Commercial	3-M	8/31/2022	12/1/2022
	HC132	HC132-	GREASE TRAP SHELLCARWASH- SHELLCARWASH	7501 Fm 1960 E	INGREASCO M	Monthly Grease Trap Inspections - Commercial	3-M	9/2/2022	12/1/2022
	HC132	HC132- GRSTRPSHERR YSCUTCO.1	GREASE TRAP SHERRY'SCUTCOVACANT	7500 Atascocita Rd	INGREASCO M	Monthly Grease Trap Inspections - Commercial	3-M	8/31/2022	12/1/2022
<u>10345</u>	HC132	HC132- GRSTRPSHIPLE YS1	GREASE TRAP SHIPLEYS- SHIPLEYS	7211 Atascocita Rd	INGREASCO M	Monthly Grease Trap Inspections - Commercial	3-M	8/31/2022	12/1/2022
<u>10338</u>	HC132	HC132- GRSTRPSHOGU NJAPANESEGRI LL1	GREASE TRAP SHOGUNJAPANESEGRILL- SHOGUNJAPANESEGRILL	7069 Fm 1960 E	INGREASCO M	Monthly Grease Trap Inspections - Commercial	3-M	9/6/2022	12/1/2022
	HC132	HC132- GRSTRPSONIC1	GREASE TRAP SONIC-SONIC		INGREASCO M	Monthly Grease Trap Inspections - Commercial	3-M	8/31/2022	12/1/2022
<u>10312</u>	HC132	HC132- GRSTRPSPORT SCLIPS7	GREASE TRAP SPORTSCLIPS- SPORTSCLIPS	19250 W Lake Houston Pkwy Dom1	INGREASCO M	Monthly Grease Trap Inspections - Commercial	3-M	9/6/2022	12/1/2022
<u>10317</u>	HC132	HC132- GRSTRPSUBWA Y1	GREASE TRAP SUBWAY- SUBWAY	7405 Fm 1960 E	INGREASCO M	Monthly Grease Trap Inspections - Commercial	3-M	9/1/2022	12/1/2022
10335	HC132	HC132- GRSTRPSUPER CUTS1	GREASE TRAP SUPERCUTS- SUPERCUTS	6400 Fm 1960 E	INGREASCO M	Monthly Grease Trap Inspections - Commercial	3-M	9/2/2022	12/1/2022
<u>10309</u>	HC132	HC132- GRSTRPSUSHI4	GREASE TRAP SUSHI-SUSHI	19250 W Lake Houston Pkwy Dom1	INGREASCO M	Monthly Grease Trap Inspections - Commercial	3-M	9/1/2022	12/1/2022
10333	HC132	HC132- GRSTRPTACOB ELL#28511	GREASE TRAP TACOBELL#2851- TACOBELL#2851	7126 Fm 1960 E	INGREASCO M	Monthly Grease Trap Inspections - Commercial	3-M	9/2/2022	12/1/2022
<u>10325</u>	HC132	HC132- GRSTRPTACOC ABANA1	GREASE TRAP TACOCABANA-TACOCABANA		INGREASCO M	Monthly Grease Trap Inspections - Commercial	3-M	9/1/2022	12/1/2022
10282	HC132	HC132-	GREASE TRAP TAILI-TAILI	7948 FM 1960 E	INGREASCO	Monthly Grease Trap	3-M	8/31/2022	12/1/2022
10347	HC132		GREASE TRAP TARGETSTORE(T2389)- TARGETSTORE(T2389)	6931 Fm 1960 E	INGREASCO M	Inspections - Commercial Monthly Grease Trap Inspections - Commercial	3-M	9/2/2022	12/1/2022
10313	HC132	HC132- GRSTRPTEXAC	GREASE TRAP TEXACO(SBRINVESTMENTS)- TEXACO(SBRINVESTMENTS)	19200 W Lake Houston Pkwy	INGREASCO M	Monthly Grease Trap Inspections - Commercial	3-M	9/1/2022	12/1/2022
<u>10318</u>	HC132	HC132- GRSTRPTGFHAI RSALON1	GREASE TRAP TGFHAIRSALON- TGFHAIRSALON	7405 Fm 1960 E	INGREASCO M	Monthly Grease Trap Inspections - Commercial	3-M	9/1/2022	12/1/2022
	HC132	HC132- GRSTRPTHECE	GREASE TRAP THECENTREATATASCAOAK S-LITTLECEASARS	6300 Fm 1960 E	INGREASCO M	Monthly Grease Trap Inspections - Commercial	3-M	9/2/2022	12/1/2022
	HC132	HC132- GRSTRPTHECE NTREATATASCA OAKS2		6300 Fm 1960 E	INGREASCO M	Monthly Grease Trap Inspections - Commercial	3-M	9/2/2022	12/1/2022
10288	HC132	HC132- GRSTRPTRAVIS	GREASE TRAP TRAVIS'- TRAVIS'	8005 Fm 1960 E	INGREASCO M	Monthly Grease Trap Inspections - Commercial	3-M	8/31/2022	12/1/2022
10322	HC132	HC132- GRSTRPWAL- MART1	GREASE TRAP WAL-MART- WAL-MART	6626 Fm 1960 E	INGREASCO M	Monthly Grease Trap Inspections - Commercial	3-M	9/2/2022	12/1/2022
10286	HC132	HC132- GRSTRPWANFU	GREASE TRAP WANFU-	8005 Fm 1960 E	INGREASCO M	Monthly Grease Trap Inspections - Commercial	3-M	8/31/2022	12/1/2022

### HC132 - InfraSMART (Scheduled Maintenance Asset Reliability Tracker)

18 Oct 2022 07:38:56AM CST

Sched#	District	Asset ID	Asset Description	Asset Address	<b>Activity Code</b>	Activity Description	Interval	Last Comp	Next Sched
10285	HC132	HC132-	GREASE TRAP	8110 Fm 1960 E	INGREASCO	Monthly Grease Trap	3-M	8/31/2022	12/1/2022
		GRSTRPWAZABI	WAZABISUSHI-WAZABISUSHI		M	Inspections - Commercial			
		SUSHI1							
10326	HC132	HC132-	GREASE TRAP WENDY'S-	7206 Fm 1960 E	INGREASCO		3-M	9/2/2022	12/1/2022
		GRSTRPWENDY	WENDY'S		M	Inspections - Commercial			
		S1							
<u>10306</u>	HC132	HC132-	GREASE TRAP WINGSTOP-	19250 W Lake	INGREASCO	Monthly Grease Trap	3-M	9/1/2022	12/1/2022
		GRSTRPWINGS	WINGSTOP	Houston Pkwy	M	Inspections - Commercial			
		TOP1		Dom1					
6285	HC132	HC132-LS1	Harris County MUD # 132 - Lift	8411 Fm 1960 Rd	PM6MMCKLV	Six Month Check Valve	2-M	10/7/2022	12/1/2022
			Station # 1	E		PM (Mechanical) must			
						verify work type			
10297	HC132	HC132-	GREASE TRAP	6946 Fm 1960 E	INGREASCO	Monthly Grease Trap	3-M	8/31/2022	12/2/2022
		GRSTRPPANDA	PANDAEXPRESS-		M	Inspections - Commercial			
		EXPRESS1	PANDAEXPRESS			-			

Harris County Municipal Ut	ility Distric	ct No. 132
DISPOSITION	NUMBER OF CALLS	PERCENTAGE
Adjustment Requests	0	0.00%
Billing Inquiries	22	17.60%
Call Back no Answer	3	2.40%
Current Resident/Pulled Meter	1	0.80%
Delinquency	20	16.00%
Escalation	7	5.60%
General Account Inquiries	26	20.80%
High Consumption	3	2.40%
IVR/AVR Payment Inquiries	2	1.60%
Misapplied Payment	0	0.00%
Miscellaneous	6	4.80%
MVI	8	6.40%
MVI/MVO	2	1.60%
MVO	6	4.80%
New Service	8	6.40%
No Water	0	0.00%
Outbound call to Area Manager/ Other De	0	0.00%
Password Reset	1	0.80%
Payment Plan	2	1.60%
Policy Dispute	0	0.00%
Reread	0	0.00%
Service Outages/Leaks	6	4.80%
Smart Meter Inquiries	0	0.00%
Tax Assessor	0	0.00%
Trash Inquiry	0	0.00%
Water Quality Concern	2	1.60%

Sample	PWSID	PWS Name	Sample Site	County	Collection	Collection	Collector	Analysis	System	Sample	Source	Chlorine	Total	E. coli
ID	PWSID	PWS Name	Sample Site	County	Date	Time	Collector	Time	Type	Туре	Source	mg/L	Coliform	E. COII
9220338	1010616	HC MUD 132	7722 Twelth Fairway	Harris	09/02/22	11:55	RD	17:00	Public	Distribution	Well	2.40	not found	not found
9220339	1010616	HC MUD 132	20327 Sunny Shore	Harris	09/02/22	12:03	RD	17:00	Public	Distribution	Well	1.85	not found	not found
9220340	1010616	HC MUD 132	20335 Atascocita Shores	Harris	09/02/22	12:10	RD	17:00	Public	Distribution	Well	1.45	not found	not found
9220341	1010616	HC MUD 132	8338 Bnunker Bend	Harris	09/02/22	12:17	RD	17:00	Public	Distribution	Well	1.50	not found	not found
9220342	1010616	HC MUD 132	8702 Summit Pines	Harris	09/02/22	12:24	RD	17:00	Public	Distribution	Well	2.10	not found	not found
9221828	1010616	HC MUD 132	7722 Twelth Fairway	Harris	09/14/22	13:02	RD	19:05	Public	Distribution	Well	1.69	not found	not found
9221829	1010616	HC MUD 132	Woods on Fairway 16	Harris	09/14/22	13:12	RD	19:05	Public	Distribution	Well	1.63	not found	not found
9221830	1010616	HC MUD 132	8602 Pine Shores	Harris	09/14/22	13:21	RD	19:05	Public	Distribution	Well	1.53	not found	not found
9221831	1010616	HC MUD 132	8702 Summit Pines	Harris	09/14/22	13:28	RD	19:05	Public	Distribution	Well	1.61	not found	not found
9221841	1010616	HC MUD 132	7068 FM 1960 24 Fitness	Harris	09/14/22	14:42	RD	19:05	Public	Distribution	Well	1.69	not found	not found



### **ENGINEER'S REPORT**

**Date:** October 20, 2022

**To:** Harris County MUD No. 132 Board of Directors

From: Nicholas N. Bailey, P.E.

BGE, Inc.

9. Approve Engineer's Report:

a. Annual Tank Evaluations: Update

Tank	Next	Age/Last	Comments
	Evaluation	Recoat	
WP2 welded GST	Mar-23	2011/2022	2022: Full rehab completed in early 2022.
WP1 HPT1	Aug-23	1997/2018	2022: Exterior only. Good overall condition.
WP1 HPT3	Aug-23	2010/2018	2022: Exterior only. Good overall condition.
WP1 bolted GST	Aug-23	1996/2018	2022: Exterior and interior. Fair overall condition.
			No corrective action recommended at this time.
WP2 HPT1	Oct-22	2014	2021: Exterior only. Fair overall condition. No
			corrective action recommended at this time.
WP1 HPT2	Mar-23	1998/2022	2022: Full rehab completed in early 2022.
WP2 bolted GST	Oct-22	1994/Unknown	2021: Overall fair exterior condition with mild
			corrosion present. Exterior inspection only.
WP1 welded GST	Sept-23	2010	2022: Exterior and interior. Fair overall condition.
			No corrective action recommended at this time.
WP2 HPT2	May-23	2019	2022: Exterior only. Good overall condition.

We are now complete with the 2022 tank inspections and are finishing up the evaluation reports.

Engineer's Report Harris County MUD No. 132 October 20, 2022 Page 2 of 4

### b. Capital Improvement Projects:

### i. Waterline Replacement, Phase 3: ACTION ITEM

We have all agency approvals on the project and are ready to begin advertising it for bids once authorized by the MUD. We will review with the board the new Construction Project Checklist items at today's meeting.

The scope of Phase 3 includes Pinehurst of Atascocita Section 1, Pinehurst of Atascocita Section 9, and Golf Villas of Atascocita (Pinehurst of Atascocita Section 3, Reserve A). We have revised the construction plans to remove the two waterline interconnect tie-ins with HCMUD151 in Pinehurst of Atascocita Section 1 as discussed previously.

### ii. Waterline Replacement, Phase 4: Update

We are almost complete with the topo survey work and are continuing with the design work for the Phase 4 waterline replacement project. Phase 4 will fill in the remaining areas between the first three phases and will have a similar quantity of waterline replacement as Phase 3.

The scope of Phase 4 includes Pinehurst of Atascocita Section 7, Pinehurst of Atascocita Section 11, Atascocita Shores Section 3, and Atascocita Shores Section 5.

### iii. Lift Station No. 1 Site Improvements: ACTION ITEM

The contractor, C3 Constructors, LLC, continues work on the project. We are presenting and recommending approval of Pay Estimate No. 1 in the amount of \$30,384.90 and Change Order No. 2 in the amount of \$16,810.00 (copy attached). The change order scope includes replacement of existing damaged concrete pavement and removal of an additional tree that was drooping over the facility.

TxDOT has agreed to relocate the permanent driveway into the facility as part of the roadway expansion project.

### iv. Kings River Road Drainage: Update

The contractor, Storm Water Solutions, LLC, is substantially complete with the work on the project. We do not have a pay estimate to present this month.

Engineer's Report Harris County MUD No. 132 October 20, 2022 Page 3 of 4

### v. Drainage Channel Culvert Crossing near Point Hole 2: Update

We have designed a 7'x4' RCB culvert crossing at the existing cart path crossing just east of the Point Hole 2 green. The new culvert will provide additional drainage capacity at the crossing and will be set at a flowline that will help reduce standing water in the upstream and downstream areas of the channel. Per discussion at last month's meeting, we have put together an exhibit showing all of the culverts with flowlines on this drainage channel.

### vi. Sanitary Sewer Line at 7903 Pine Green Lane: Update

We continue to work on obtaining final agency approvals on the construction plans. The purpose of the project is to address multiple sags in the back-of-lot sanitary sewer line, which over time are causing clogs. The design includes a new, deeper sanitary sewer line in this area that can be installed via trenchless construction, with relatively minor impact on the surface.

### Additional Drainage Areas: Update

Below is our list of areas of potential drainage improvements:

- 1. Drainage Channel Outfall to Atascocita Shores I have followed up again with the Harris County Precinct 3 staff regarding the Teams meeting I had with them to discuss concerns and possible partnership options for the drainage channel between the bulkhead/weir and the outfall at Atascocita Shores Drive. They said they are still reviewing the situation and discussing with Harris County Flood Control District.
- 2. 20319 Allegro Shores The contractor who provided a proposal through Inframark last month for replacement of an existing grate inlet with a Type E inlet has now completed the work. The Type E inlet should be less susceptible to blockage by leaves and debris.

### c. Atascocita Joint Operations Board: Update

The board met on Tuesday. A Notice to Proceed has been issued effective 11/1/22 for the WWTP rehabilitation project rebid.

Engineer's Report Harris County MUD No. 132 October 20, 2022 Page 4 of 4

- d. Development Plan Reviews: No Update
- e. Review and Authorize Capacity Commitments: No Update

### **ACTION ITEMS:**

- 1. Approve Pay Estimate No. 1 for Lift Station No. 1 Site Improvements.
- 2. Approve Change Order No. 2 for Lift Station No. 1 Site Improvements
- 3. Authorize Engineer to begin advertising for bids for Waterline Replacement, Phase 3 project.



September 30, 2022

Harris County MUD No. 132 c/o Myrtle Cruz Inc 3401 Louisiana Street, Suite 400 Houston, Texas 77002

Attention: Karrie Kay

Re: Pay Estimate No. 1 Harris County MUD 132 Lift Station No. 1 Site Improvements BGE Job No. 9837-00

Dear Ms. Kay:

Enclosed herewith is Pay Estimate No. 1 from C3 Constructors, LLC for work performed on the referenced project for the period indicated. I have reviewed the quantities completed and submitted for payment, and recommend that this estimate be processed for payment. The enclosed estimate is for your further handling and processing.

Should you have any questions regarding this pay estimate, please contact me at 281-558-8700.

Sincerely,

Gary L. Goessler, PE Project Manager, Construction Management TBPE Registration No. F-1046

cc: Jay Newberry- C3 Constructors, LLC
Kathleen Ellison - Norton Rose Fulbright US LLP
Jane Maher - Norton Rose Fulbright US LLP
Nick Bailey, PE - BGE
Kyle Adams, PE - BGE

## Lift Station No. 1 Site Improvements

Harris County MUD No. 132	c/o Myrtle Cruz Inc	3401 Louisiana Street, Suite 400	Houston, Texas 77002
Owner.			

×a×
Karrie
Attention:

Attention: Jay Newberry

Contractor: C3 Constructors, LLC 502 W. Montgomery # 515 Willis, Texas 77378

BGE Job No. 9837-00	Estimate Period: 08/22/22 - 09/30/22	Contract Date: August 11, 2022	Notice to Proceed: August 22, 2022	Contract Time: 90 Calendar Days	Time Charged: 40 Calendar Days	Approved Extensions: 0 Calendar Days	Time Remaining: 50 Calendar Days
	175,000.00	4,760.00	179,760.00	33,761.00	3,376.10	30,384.90	
:44	69	69	69	69	49	69	49
Pay Estimate No.	Original Contract Amount:	Change Orders:	Current Contract Amount:	Completed to Date:	Retainage 10%	Balance:	Less Previous Payments:

Recommended for Approval:

30,384.90

Current Payment Due:

Gary L. Goessler, PE

Project Manager, Construction Management TBPE Registration No. F-1046

.

C3 Constructors, LLC

Harris County MUD No. 132 Lift Station No. 1 Site Improvements BGE Job No. 9837-00 Pay Estimate No. 1

ltem	ray Estimate No. 1  Description	Contract	Unit	Unit	Unit Price	Amount	Completed	Amount	Previous	Previous	Total	Total
	UNIT A: BASE BID ITEMS:	Quantity					This Period	This Period	Period	Amount	Completed	
4	Site Preparation: to remove trees, stumps, logs, vegetation, rubbish, debris, organic matter and other objectionable material per the specifications (includes stripping existing topsoil; stockpilling topsoil; replacing topsoil over all disturbed areas unless otherwise instructed; and positive drainage for the entire site)	Ó	10 AC	<b></b>	75,000.00 \$	7,500.00	0,10 \$	7,500.00	0.00	4.	0.10 \$	7,500.00
7	Remove and dispose of existing masonry fence	53,0	90 F	69	100.00 \$	5,300.00	\$3.00 \$	5,300.00	0.00 \$	ж	53.00 \$	5,300.00
ಣೆ	OFF-SITE Fill dirt to be imported and spread on site as shown in the plans (includes prooffolling, hauling and spreading excavation, and compacting fill to within 95% of ASTM D699). Imported general fill soils must be free of organics, oversized materials, degradable, and/or deleterious materials. Oversized material and/or rubble, if any, should be less than 4 inches in dimension. Nesting or grouping of large particles must not be permitted as to avoid creating voids. Depending on the soil moisture at the time of grading, aeration or wetting of the soil moisture are required to achieve proper compaction and moisture requirements.	125	00.	€9	140.00 \$	17,500.00	125.00 \$	17,500.00	9 00°0	3	125.00 \$	17,500.00
4	Proposed masonry fence	40.0	00 LF	↔	\$ 00.098	34,000.00	0.00 \$	39	0.00		0:00 \$	()
ιά	Proposed cantilever gate	2.1	S7 00	49	9,500.00	9,500.00	\$ 00.0	ĸ	00.00	X	\$ 00.0	*
6	6-inch Reinforced Concrete Pavement, No. 4 Rebar on 12" C-C.	419.0	ys 00	69	120.00 \$	50,280.00	\$ 00:00	•()	0.00	•)	\$ 00'0	r
7	6-inch Subgrade Preparation (including proof-rolling, mixing stabilizer or scarifying and compaction to 95% of ASTM D 698)	458	.00 SY	↔	30.00 \$	13,740.00	9 00:0	y .	0.00	×	0.00	x

C3 Constructors, LLC

Harris County MUD No. 132 Lift Station No. 1 Site Improvements BGE Job No. 9837-00 Pay Estimate No. 1

Item	n Description	Contract Unit Quantity	Unit Price	Amount	Completed Amount This Period This Period	Previous P Period A	Previous Amount	Total Completed	Total
œi	Hydrated Lime for Subgrade (6% by dry weight)	8.00 TONE \$	400.00 \$	3,200.00	\$ 00.0	0.00 \$	0	\$ 00.0	(p)
6	Fly Ash for Subgrade (7% by dry weight - 6" at 40 lb./SY)	9.00 TONS \$	300.00	2,700.00	0.00 \$	9 00:00	31	0.00 \$	2007
10	Dowel into existing concrete pavement	1.00 LS \$	1,200.00 \$	1,200.00	\$ 00.0	\$ 00.0	ж	0.00 \$	κ
Ź,	Connect to paving header transition with existing load transfer device at TxDOT ROW	1.00 EA \$	1,900.00 \$	1,900,00	\$ 00.0	0.00 \$	((*))	0.00 \$	(( <b>a</b> ))
12.	Proposed Bollards	1.00 LS \$	11,900.00 \$	11,900.00	\$ 00.0	0.00 \$		0.00 \$	<b>x</b> 5.
<u>€</u>	Stabilized Construction Access	1.00 EA \$	1,900.00 \$	1,900.00	1.00 \$ 1,900.00	0.00 \$	*	1.00 \$	1,900.00
<del>4</del> .	Reinforced Filter Fabric Fence	322.00 LF \$	3.00 \$	966.00	322.00 \$ 966.00	\$ 00.0	010	322.00 \$	966.00
<del>1</del> 5.	Hydromulch Seeding all disturbed areas by construction	0.10 AC \$	26,100.00 \$	2,610.00	0.00 \$	\$ 00:0	6.	00:00	*
9	Concrete Washout	1.00 EA \$	1,804.00 \$	1,804.00	0.00	0.00 \$	(#	0.00 \$	(%
	Unit A: Base Bid Items - Subtotal		49	166,000.00	\$ 33,166.00	B	*	49	33,166.00
	UNIT B: EXTRA PAY ITEMS								
4	Miscellaneous Excavation (\$4.00 per CY minimum)	100.00 CY \$	\$ 00.00	6,000.00	\$ 00.0	0.00 \$		0:00 \$	*
%	Cement Stabilized Sand (\$22.00 per CY minimum)	\$0.00 CY \$	\$ 00.09	3,000.00	\$ 00.0	0.00 \$	*	0.00	*

C3 Constructors, LLC

595.00 595.00 33,761.00 Total 69 0.00 ↔ 0.13 \$ 0.00 Total Completed Previous Amount 63 (1) \$ 00.0 Э 69 49 <del>69</del> ы 0.00 0.00 Previous Period 595.00 33,761.00 595.00 Amount This Period €9 0.13 \$ 69 0.00 0.00 Completed This Period 9,000.00 175,000.00 4,760.00 4,760.00 179,760.00 Amount 69 4,760.00 \$ 69 ₩ 69 Unit Price 69 ë C 1.00 LS Contract Quantity Remove and Replace Approximately 7 LF of Masonry Fence Damaged By Others Hamis County MUD No. 132 Lift Station No. 1 Site Improvements BGE Job No. 9837-00 Pay Estimate No. 1 Description Unit B: Extra Pay Items - Subtotal 8 Change Order No. 1 - Subtotal Total Contract Amount: Change Order No. 2 Change Order No. 3 Change Order No. 1 Totals: Item

#### **CONTRACTOR AFFIDAVIT FOR PARTIAL PAYMENT**

STATE OF TEXAS

"Construction of Lift St Harris County, Texas."	ation No. 1	Site Impr	ovements fo	r Harris Co	ounty MUD	No. 132
Municipal Utility Distric improvements and/or addi						of certain
ofC3 Constructors, LLC (materials pursuant to that, 20	certain Cont	ract entere			day of Augi	ust
BEFORE ME, the undersigned Chris Wade		t	he Presiden	it		
COUNTY OF HARRIS	§					

The undersigned, being by me duly sworn, states upon oath that the materials supplied in connection with CONTRACTOR's Application for Partial Payment No. \_1\_\_\_, dated \_9/30/2023 (the "Application Date"), represents the actual cost of sound materials that have been or will be fabricated into the Work in compliance with the agreed to plans and specifications (and all authorized changes thereto).

The undersigned further states that as of the Application Date, CONTRACTOR has paid all bills and claims for materials supplied in connection with the aforesaid Partial Payment, and that there are no outstanding unpaid bills or claims for labor performed or materials furnished.

CONTRACTOR acknowledges complete satisfaction of, and forever waives and releases, all claims of every kind against OWNER or the property where the labor and/or materials were installed, including, without limitation, any liens or potential liens, which CONTRACTOR may have as a result of, or in connection with, the labor and/or materials supplied in connection with the aforesaid Partial payment.

CONTRACTOR represents that the person executing this affidavit on behalf of CONTRACTOR is duly authorized to sign this affidavit and to legally bind CONTRACTOR hereto. All of the provisions of this affidavit shall bind CONTRACTOR, its heirs, representatives, successors and assigns and shall inure to the benefit of OWNER, and its legal representatives, successors, assigns.

This affidavit is being made by the undersigned realizing that it is in reliance upon the truthfulness of the statements contained herein that a partial payment under said Contract is being made, and in consideration of the disbursement of said partial payment by OWNER.

CONTRACTOR HEREBY AGREES TO DEFEND, PROTECT, INDEMNIFY AND HOLD OWNER SAFE AND HARMLESS FROM AND AGAINST ALL LOSSES, DAMAGES, COSTS, AND EXPENSES OF ANY CHARACTER WHATSOEVER SPECIFICALLY INCLUDING COURT COSTS, BONDING FEES, AND ATTORNEY FEES ARISING OUT OF OR IN ANY WAY RELATING TO CLAIMS FOR UNPAID LABOR OR MATERIALS FURNISHED AS OF THE APPLICATION DATE.

oer, 20	22
C3 CONSTRUCT By: Name Printed: Title:	TORS, LLC Chris Wade President
	on this the 23 day of which, witness my hand and seal
Notary's Name	Jawberry
	C3 CONSTRUCT By:  Name Printed:  Title:  ersigned authority, to certify  Notary Public,

## Harris County MUD No. 132

## **CHANGE ORDER**

		-	Number Tv
PROJECT:	LIFT STATION No. 1 SITE IMPROVEMENTS	DATE:	SEPTEMBER 27, 2022
Owner:	HARRIS COUNTY MUD NO. 132 c/o Norton Rose Fulbright US LLP 1301 McKinney, Suite 5100 Houston, Texas 77010		
	ATTENTION: TIM STINE		
CONTRACTOR:	C3 Constructors, LLC Attention: Jay Newberry	Engineer:	BGE, Inc. Јов No. 9837-00
	Change in Scope of Work: See attached summange Order: Additional area of existing paveme		scement, along with removal of tree along
Change in Cont Original Contrac 175,00	t Price	Change in Col Original Contra 90 Calendar Da	act Time
Net Changes fro 4,76	om Previous Change Orders 0.00	Net Changes ( 0 Calendar Da	rom Previous Change Orders ys
Contract Price I S 179,76	Prior to This CO 0.00	Contract Time 90 Calendar Da	e Prior to This CO ays
Net Increase (De	ecrease) of This CO 0.00	Net Increase ( 0 Calendar Da	Decrease) of This CO ys
Contract Price \	With All Approved Change Orders 0.00	Contract Time 90 Calendar Da	e With All Approved Change Orders ays
RECOMMENDED: By: Engine	APPROVED:  By:  Own	er	ACCEPTED:  By: Jun lew levy Contractor
Date: 9/27	7/22 Date:		Date: 9/27/22
TBPE Registration	on No. F-1046		

Harris County MUD No. 132 Lift Station No. 1 Site Improvements BGE Job No. 9837-00 CO2-Summary

<u>ltem</u>	Quantity	Unit		Unit Cost	Total
Remove and replace approximately 522 Square Feet of damaged driveway and subgrade that was damaged by others. (29' X 18')	1.00	LS	\$	15,340.00	\$ 15,340.00
Remove tree by cutting down, haul off and grind stump below grade.	1.00	LS	\$	1,470.00	\$ 1,470.00
	GRA	AND TO	ΓAL:		\$ 16,810.00

### **CERTIFICATE OF INTERESTED PARTIES**

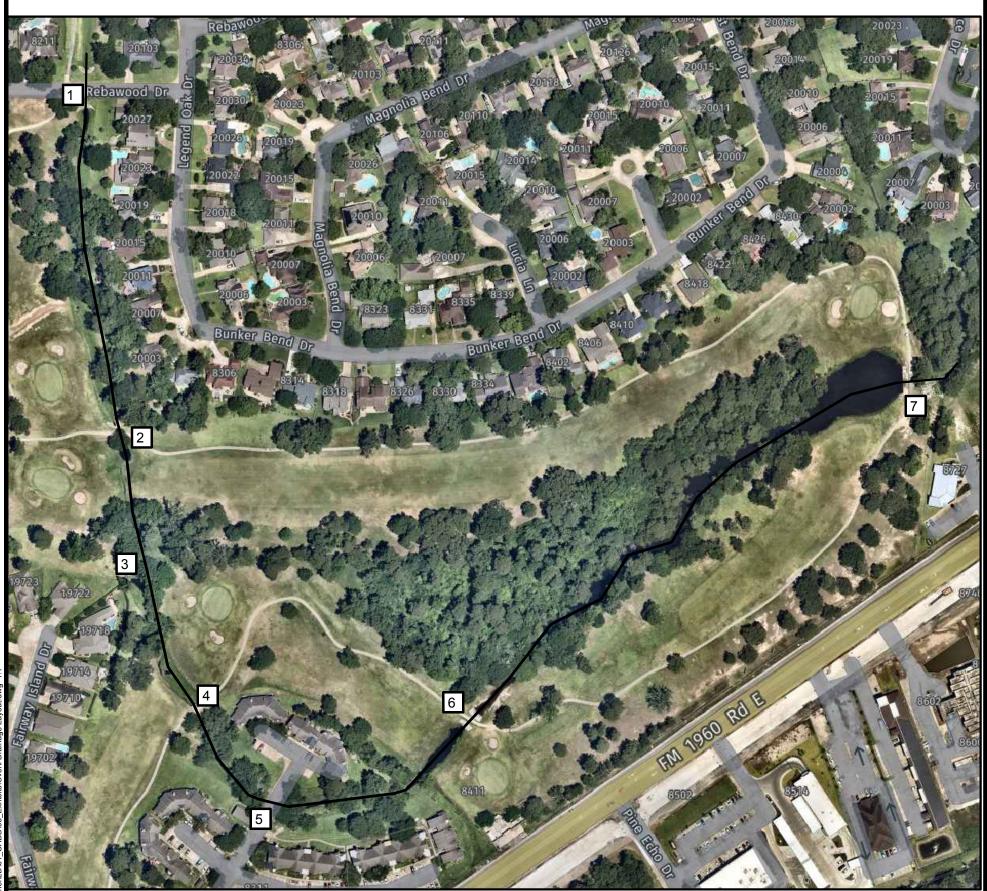
FORM 1295

						1 of 1	
	Complete Nos. 1 - 4 and 6 if there are interested parties. Complete Nos. 1, 2, 3, 5, and 6 if there are no interested parties.				OFFICE USI	E ONLY I OF FILING	
1	Name of business entity filing form, and the city, state and coun of business.	try of the business e	ntity's place		cate Number:		
	C3 Constructors LLC				2022-938452		
	Willis, TX United States			Date F	iled:		
2		e contract for which	the form is	09/27	/2022		
	being filed. Harris County MUD No. 132			Date A	\cknowledged:	:	
3	Provide the identification number used by the governmental ent description of the services, goods, or other property to be provided 9837-00			the co	ntract, and pro	vide a	
	Lift Station No. 1 Site Improvements Change Order No. 2 Dri	veway Repair/Tree f	Removal				
4						f interest	
	Name of Interested Party	City, State, Country	/ (place of busin	ess)		pplicable)	
_				$\dashv$	Controlling	Intermediary	
_				$\rightarrow$	·	_	
				_			
-	* * * * * * * * * * * * * * * * * * *			-+			
_	The second secon						
5	Check only if there is NO Interested Party.						
6	UNSWORN DECLARATION						
	My name is <u>Jay Newberry</u>		and my date of t	oirth is_	01/19/1973		
	My address is 3331 Flanders Drive	Porter			77365	, <u>USA</u> .	
	(street)	(city)	(sta	ate)	(zip code)	(country)	
	I declare under penalty of perjury that the foregoing is true and correct	et.					
	Executed in Montgomery Count	y, State of Texas	, on the	27 da	ay of September	er , 20 22	
			^		(month)	(year)	
		Jans New	Peru				
	<del>a a a a</del> a	Signature of authori	zed agen) of cont	racting	business entity		
			(notionality				

# LEGEND

- 1 REBAWOOD DRIVE CROSSING 60" RCP FL 54.76
- 2 EXISTING 60" CMP CROSSING: FL 53.90
- 3 EXISTING 60" CMP OUTFALL: FL 52.41
- 4 EXISTING (2) 66" CMP CROSSING: FL 53.86
- 5 EXISTING (2) 60" RCP CULVERT CROSSING: FL 53.13
- 6 EXISTING (2) 66" & (2) 48" CMP CROSSING: FL 52.75
- 7 WEIR / BULKHEAD: ELEVATION 52.70







BGE, Inc. 10777 Westheimer, Suite 400, Houston, TX 77042 Tel: 281-558-8700 ● www.bgeinc.com TBPE Registration No. F-1046

HCMUD132 OVERALL DRAINAGE LAYOUT

 Scale:
 Job No.:
 Date:
 Exhibit:

 NTS
 10154-00
 9-22
 1



HARRIS COUNTY MUD No. 132
3rd Quarter 2022 - Drainage Maintenance

October 20, 2022

**SUMMARY** 

Since revising the mowing schedule and maintenance areas, our crews have been doing well and

staying on schedule despite irregular rain patterns. Rainfall for the past 30 days has been

approximately a half-inch with over eight inches in the past 90 Days.

During the most recent quarterly trimming along channel areas, several trees where observed which

should be removed. This includes dead trees, fallen trees and some smaller trees growing into the ditch

by apartment which can block flow (See photos 1-4 for a few examples). We would recommend

having these removed during winter months. A proposal is attached for consideration – the most recent

tree removals along channel were approved/performed in early 2020.

With temperatures beginning to drop, we will soon be applying the Fall Overseed & Fertilization to

areas designated within contract. All inlet structures are clear and free of blockages. There are no

additional concerns at this time.

Sincerely,

TYLER STUCKEY

Project Manger

Exhibit J

# **Channel Areas**

































Rebawood North
(Near Legend Oak Dr)





# Rebawood South (Near Atascocita Shores Dr)





## **Kings River Ditch**











#### **PROPOSAL Tree Removals**

October 20, 2022

HC MUD 132 C/O: Norton Rose Fulbright

Accepted this \_\_\_\_\_\_ day of \_\_\_\_\_\_ 2022

1301 McKinney St, STE 5100 Houston, TX 77010 - 3031	
Recommended Option:  Tree Removals – 1 LS @ \$9,647.53 / LS	icantly blocking water flow
Alternate Option:  Tree Removals – 1 LS @ \$8,015.71 / LS	
	Total \$9,647.53
	<b>Total</b>
Sincerely,	
Sincerely, SHANE STUCKEY President	
SHANE STUCKEY	
SHANE STUCKEY	
SHANE STUCKEY	• •
SHANE STUCKEY	Sales Tax (Not Included) N/A

Title: \_\_\_ Signature: Print Name: \_\_\_\_

TAX EXEMPT YES NO

5.7.4. Beginning with the commencement of construction Work on the Project, the Contractor shall hold progress meetings at the Site with the Owner's Representative and the Engineer's Representative. At such meetings, the progress of the Work shall be reported in detail with reference to the Construction Schedule and all other construction schedules. Each Subcontractor then performing Work on the Project shall have a competent representative present at each weekly meeting to report on the condition of his Work and to receive information regarding the performance of future work by the Subcontractor.

#### 5.7.5. Electronic Transmittals

- 5.7.5.1 Except as otherwise stated elsewhere in the Contract, the Owner, Engineer, and Contractor may transmit, and shall accept, Project-related correspondence, text, data, documents, Construction Drawings, information, and graphics, including but not limited to shop drawings and other submittals, in electronic media or digital format, either directly, or through access to a secure Project website.
- 5.7.5.2 If the Contract does not establish protocols for electronic or digital transmittals, then Owner, Engineer, and Contractor shall jointly develop such protocols.
- 5.7.5.3 When transmitting items in electronic media or digital format, the transmitting party makes no representations as to long term compatibility, usability, or readability of the items resulting from the recipient's use of software application packages, operating systems, or computer hardware differing from those used in the drafting or transmittal of the items, or from those established in applicable transmittal protocols.

#### 5.8 SHOP DRAWINGS, PRODUCT DATA AND SAMPLES

- The Contractor shall submit, with reasonable promptness and in such 5.8.1. sequence as to cause no delay in the Work or in the work of any separate Contractors, all shop drawings, product data and samples required by the Contract Documents at the times specified in the Construction Schedule. Such shop drawings, product data and samples shall be submitted simultaneously to the Owner and Engineer. The Contractor acknowledges and agrees that the Engineer's review of shop drawings will be conducted only after the Contractor has coordinated the shop drawings to indicate field conditions and proposed deviations from the Contract Documents and/or other requirements which affect the requirements of the Contract Documents and only after the Contractor has complied with all other requirements of the Contract Documents relating to the submission of shop drawing submittals. Contractor shall submit separate, specific written notice of any variation to Owner and Contractor and, in the case of shop drawings, shall also make specific notation on each shop drawing submitted for review and approval. All shop drawing submittals shall indicate that the required coordination has been performed. The Contractor shall be responsible for any delays resulting from the failure to provide such coordination. However, if after such coordination is performed an Excused Delay occurs, the Contractor shall not be responsible for such Excused Delay and shall be entitled to the applicable remedies set forth herein.
- 5.8.2. By submitting shop drawings, product data and samples, the Contractor represents that the Contractor (or its Subcontractors) has determined and verified all materials, field measurements and field construction criteria related thereto, or will do so, and that Contractor has checked and coordinated the information contained within such submittals with the requirements of the Work and of the Contract Documents.

Except as otherwise required for the safety or protection of persons or the Work or property at the Site or adjacent thereto, and except as otherwise stated in the Contract Documents, in the absence of any Laws or Regulations or deed restrictions to the contrary, Contractor may perform the Work fon holidays, during any or all hours of the day, and on any or all days of the week from dawn to dusk (unless night time work is required due to an emergency), at Contractor's sole discretion. However, the, except as follows: The Contractor shall be responsible for the cost of any overtime pay or other expense incurred by the Owner for the Owner's Representative or Engineer's services (including the Engineer's Resident Representative, if any), and construction observation services, occasioned by the performance of Work on Saturday, Sunday, any legal holiday, or as overtime on any regular work day. If Contractor is responsible but does not pay. or if the parties are unable to agree as to the amount owed, then Owner may impose a reasonable set-off against payments due.] [during regular working hours, 7:00 AM through 6:00 PM, Monday through Friday. Contractor will not perform Work on a Saturday. Sunday, or any legal holiday, unless Owner provides written consent thereto. Legal holidays are defined as follows: New Year's Day, Memorial Day, Independence Day, Labor Day, Thanksgiving Day, Friday immediately following Thanksgiving Day, and Christmas Day.

#### 5.12 PREVAILING WAGE RATES

- 5.12.1. Chapter 2258 of the Texas Government Code provides that any political subdivision of the State of Texas shall determine the general prevailing wage rate received by the classes of workers employed on projects similar to this project and shall specify in the call for bids and in the Contract the applicable minimum wage rates. The statute further provides that the Contractor or Subcontractors shall pay, as a penalty, to the Owner Sixty Dollars (\$60.00) for each worker employed for each calendar day or part of the day that the worker is paid less that the wage rates stipulated in the Contract. The Owner is authorized to withhold from the Contractor the amount due under Contract.
- 5.12.2. Chapter 2258 of the Texas Government Code also requires that the Contractor and Subcontractors keep an accurate record of the name and occupations of all persons employed by them in the construction of the Project and to show the actual per diem wages paid to each worker. These records are open to the inspection of the Owner.
- 5.12.3. The minimum wage rates that apply to this Contract are the City of Houston Prevailing Wage Rates in effect at the time bids are received.

#### 5.13 MATERIALS AND EQUIPMENT

- 5.13.1. All materials and equipment furnished under this Agreement shall be of good quality and new, except as and unless otherwise provided in the Contract Documents. All special warranties and guarantees required by the Specifications shall expressly run to the benefit of Owner. If required by Engineer, Contractor shall furnish satisfactory evidence (including reports of required tests) as to the source, kind, and quality of materials and equipment.
- 5.13.2. All materials and equipment shall be stored, applied, installed, connected, erected, protected, used, cleaned, and conditioned in accordance with instructions of the applicable Supplier, except as otherwise may be provided in the Contract Documents. . Manufactured articles, material and equipment shall be supplied, installed, connected, erected, used, cleaned and conditioned as directed by written instructions of the manufacturer.

#### **5.18 AUDIT**

The Contractor shall maintain and produce, and shall require 5.18.1. Subcontractors to maintain and produce, any and all data which the Owner may request for any purpose of determining the correctness and allowability of the charges made pursuant to this Agreement, including all items in the cost of the Work and in any Change Order (except that these provisions shall not apply to Work contracted on the basis of a lump sum). The Contractor shall keep, and shall require all Subcontractors to keep, such full and detailed accounts as may be necessary to reflect its operations with respect to such charges, and the system adopted shall be such as is satisfactory to the Owner. The Owner, its lenders, accountants, agents and employees, shall be afforded access at all reasonable times to the Contractor's and Subcontractors' books, correspondence, instructions, receipts, vouchers, memoranda, subcontracts, purchase orders and records of all kinds, relating to all Work under this Agreement as well as to changes in the Work and extras. In regard to the foregoing and generally, the Contractor hereby authorizes the Owner, and shall require all Subcontractors to authorize the Owner, to check directly with all Subcontractors, as to the charges for any labor, material and other items appearing in the Contractor's bills rendered to the Owner and the balances due on such charges and to obtain sworn statements and waivers of lien from any such suppliers. Upon completion of the Project, the Owner shall have the right to audit the books and records of the Contractor and its Subcontractors in order to verify the cost of the Work as represented by the Contractor in its Applications for Payment. All records relating to the Project, including all records required by this paragraph, shall be preserved for a period of four (4) years after Final Payment, or for such longer period as may be required by law.

#### 5.19 ADDITIONAL CONTRACTOR DUTIES.

Contractor shall: (1) obtain required governmental approvals permits 5.19.1. and schedule necessary governmental inspections; (2) schedule, coordinate and monitor Subcontractor manpower requirements and material deliveries for adequacy and execute corrective measures as required; (3) maintain daily supervision of construction, resolve field conflicts and problems, enforce conformance to Construction Drawings and Specifications, maintain quality control, monitor periodic cleaning; (4) review required Subcontractor shop drawings, product data and samples for conformance with the Construction Drawings and Specifications, field dimensions, etc. and submit to Owner for necessary approvals; (5) coordinate and expedite Owner's or Engineer's requests for pricing, approvals and Change Orders, and execution of revisions to Work in progress; (6) if requested by Owner, maintain inventory of materials furnished by the Owner; (7) attend weekly job progress meetings with Engineer, Owner's Representative and Owner's Consultants; (8) where allowances have been included in this Agreement for time and material work, approve Subcontractor's daily work tickets and monitor the Subcontractor's performance; (9) prepare and submit monthly applications for payment; and (10) schedule with Owner and attend punch list inspection upon Substantial Completion, and complete punch list work as required by the Contract Documents.

#### 5.20 MATERIAL CHANGE TO WORK

5.20.1. The description of the Work in further detail by the Engineer or the Owner subsequent to the execution of this Agreement, whether through the issuance of written Specifications, directions or clarifications, the issuance of further and more detailed Construction Drawings or otherwise, shall not entitle the Contractor to any compensation in addition to the Contract Price, or to any extension of the Completion Date(s), unless and only to the extent that such later description constitutes a "Material Change" in the Work, which is defined as any one of the following: (1) a description of the Work that involves work of a

with the approved schedule and as necessary to complete the Work in accordance with the requirements of the Contract Documents, subject to the Contractor's right to make claim for an extension of the Completion Date(s) and/or an increase in the Contract Price pursuant to the applicable provisions of this Agreement.

#### 7.4 LIQUIDATED DAMAGES

7.4.1. The Contractor and the Owner agree that time is of the essence of this Contract and Contractor's failure to complete the Work by the Completion Date will cause harm to the Owner. The Contractor and the Owner further agree that the harm the Owner would sustain and the actual measure of damages the Owner would incur from the breach are incapable or very difficult to ascertain. Therefore, the Contractor and the Owner agree that for each and every calendar day the Work or any portion thereof shall remain uncompleted after the Completion Date, Contractor shall be liable to Owner for liquidated damages in the amount of \$150\_\_\_\_ for such calendar day, which sum the parties agree is a reasonable forecast of the damages the Owner will sustain per day that the Work remains uncompleted and in no way constitutes a penalty. The Owner shall have the option to deduct and withhold said amount from any monies that the Owner owes the Contractor or to recover such amount from the Contractor or the sureties on the Contractor's bond.

#### 7.5 ECONOMIC DISINCENTIVES AND INCENTIVES

- 7.5.1. Economic Disincentive. The Contractor and the Owner agree that time is of the essence of this Contract. The Contractor acknowledges and agrees that the Owner individually and by and through Owner's constituents will incur substantial losses and damages if the Project is not complete by the Completion Date, including additional costs of Consultants, economic impact to the area of the Owner surrounding the Project, value of time lost in delay, extra fuel expended, increases in accident frequency and severity, and inconvenience to Owner's constituents adjacent to the Project and the general public. Therefore, the Contractor and the Owner agree that for each and every calendar day the Work or any portion thereof shall remain uncompleted after the Completion Date, Contractor shall be liable to Owner for \$1,000\_\_\_\_ day in economic disincentive damages pursuant to Section 49.271(e), Texas Water Code. The Owner shall have the option to deduct and withhold said amount from any monies that the Owner owes the Contractor or its sureties or to recover such amount from the Contractor or the sureties on the Contractor's bond.
- 7.5.2. The Owner shall be entitled to either liquidated damages or economic disincentives, but not both.
- 7.5.3. Economic Incentive. The Contractor and the Owner further agree that the Owner will pay to the Contractor an incentive payment of \$1,000\_\_\_\_\_ for each day up to the total of twenty-five (25) days that the Work is completed prior to the Completion Date, up to a total maximum payment of \$25,000\_\_\_\_\_. The Work shall be considered complete for purposes of this paragraph only if the Owner determines in its sole discretion that the entire Work is complete with no items incomplete. Partial occupancy or use of any portion of the entire Work does not constitute compliance with this incentive clause.

#### 7.6 SUBSTANTIAL COMPLETION AND FINAL COMPLETION

7.6.1. As used herein, "Substantial Completion" and/or "Substantially Complete" shall mean that: (1) the Work for the Project has been fully completed in accordance with the Contract Documents except and only for minor items that will not unreasonably affect

the Owner's ability to use the Project for its intended purpose without unreasonable disruption or interference caused by the need to complete any of the Work then remaining to be completed; (2) the Work has been entirely installed, backfilled, passed any relevant hydrotest(s), the temporary hydrotest accommodations have been removed (including without limitation skillets, test flanges, etc.); (3) if so required by the Owner, the Engineer has certified that the Project is complete as required by subclause (1) above; and (4) all operational systems and elements that are part of the Project, including mechanical, are functioning as required by the Contract Documents.

- 7.6.2. When the Contractor considers that the Project, or a portion thereof which the Owner agrees to accept separately, is Substantially Complete, the Contractor shall prepare and submit to the Engineer and Owner a comprehensive punch list of items to be completed or corrected. The Contractor shall proceed promptly to complete and correct items on the punch list. Failure to include an item on such punch list does not alter the responsibility of the Contractor to complete all Work in accordance with the Contract Documents. Upon receipt of the Contractor's punch list, the Engineer and Owner will make an inspection to determine whether the Work or designated portion thereof is Substantially Complete. If the Engineer's or Owner's inspection discloses any item, whether or not included on the Contractor's punch list, which is not in accordance with the requirements of the Contract Documents, the Contractor shall, before issuance of the Certificate of Substantial Completion for the Project, complete or correct such item. The Contractor shall then submit a request for another inspection by the Engineer and Owner to determine Substantial Completion of the Project.
  - 7.6.2.1 If the Work requires re-inspection or re-testing by Engineer to determine Substantial Completion of the Project, the cost of such re-inspection or re-testing, including the cost of time, travel and living expenses, shall be paid by Contractor to Owner. If Contractor does not pay, or the parties are unable to agree as to the amount owed, then Owner may impose a reasonable set-off against payment.
- 7.6.3. When the Work or designated portion thereof is Substantially Complete, the Owner will authorize the Engineer to prepare a Certificate of Substantial Completion of the Project which shall establish the date of Substantial Completion of the Project, shall establish responsibilities of the Owner and Contractor for security, maintenance, heat, utilities, damage to the Work and insurance, and shall fix the time within which the Contractor shall finish all items on the list accompanying the Certificate. The Certificate of Substantial Completion for the Project shall be submitted to the Owner and Contractor for their written acceptance of responsibilities assigned to them in such Certificate.
- 7.6.4. Upon Substantial Completion of the Work for the Project (or a designated portion thereof, as applicable), the Contractor may submit an Application for Payment for a sum sufficient to increase the total payments to the total amount of the Contract Price, less 150% of such amounts as the Owner shall reasonably determine for Work not yet completed, including all remaining punch list items. The Owner shall not be required to release the 150% withheld pursuant to this paragraph 7.6.4 until Contractor achieves Final Completion, unless and only to the extent required by applicable law.
- 7.6.4. 7.6.5. Punch List Responsibility. The Contractor acknowledges and accepts that during the period when the Contractor is completing its punch list Work, the Owner may be using or preparing to use the Project, and that disputes may arise between the Owner and Contractor as to the responsibility for certain punch list items or other corrective Work (i.e. the Contractor may claim that the punch list item or corrective Work is required due to damage

of the Owner, Engineer, separate Contractor or their employees or agents, or by Material Changes in the Work, or by labor disputes, fire, unusual and unavoidable delay in deliveries or unavoidable casualties.

7.8.1.1 Time taken by the Owner, Owner's Consultants and/or Engineer to review and/or approve shop drawings or other submittals or to respond to requests for information ("RFIs") or the other interpretations or clarifications with respect to the Contract Documents shall not be considered an Excused Delay unless the duration of the review, approval or response time exceeds fourteen (14) days from the actual receipt of the shop drawing, submittal or RFI and not then unless and only to the extent that such failure is in fact the cause of a delay in the completion of the Work beyond the Completion Datesand only if Contractor was not instructed by Owner (upon receipt of the request), and/or could not implement, an appropriate mitigation of the impact to the schedule (without additional cost, unless such cost was agreed to be paid by Owner). In this regard, in connection with the submission of any shop drawing, submittal, RFI or other request the Contractor shall (i) identify the date when a response is required in order to avoid delaying completion of the Work beyond the Completion Dates, and (ii) explain what the effect will be to the actual date of completion of the Work if a failure to receive such a response (so that Owner can assess whether and to what extent mitigation efforts are necessary based on the nature of the request and the related time required to respond). The Owner's Representative shall coordinate with the necessary parties to attempt to expedite receipt of reviews or approvals and shall attempt to secure a two business day turn-around in the event the requested review or approval or RFI is due to unforeseen events during construction.

7.8.1.2 Delays caused by adverse weather conditions shall not be considered Excused Delays unless the adverse weather condition at issue is more severe than one would reasonably expect to encounter at the Site based on historical conditions over the past fifteen years as established by the National Weather Service; and (ii) the Contractor notifies Owner by telephone voice mail message or email within <a href="#">10ne</a> business day after Contractor becomes aware of the occurrence of the event and the expected impact on the schedule, unless such event renders all communication impossible; and (iii) such adverse weather conditions in fact cause a critical path delay in Contractor's performance of the Work. A delay of a non-time critical activity is not cause for extension of the Completion Dates.

- 7.8.2. In the event of an Excused Delay, the Contractor shall be entitled to an extension of the Completion Dates, but only to the extent that there is an actual delay to the to the completion of the entire Work beyond the Completion Dates (delays of only certain trades will not be considered an Excused Delay unless they in turn delay Substantial Completion of the entire Work for the Project), measured by the number of days, or portions thereof, that the Substantial Completion of the Work is actually delayed by such Excused Delay. Contractor shall not be entitled to an extension of Completion Dates for any delay if such delay is concurrent with a delay, disruption, or interference caused by or within the control of Contractor.
- 7.8.3. The Contractor shall not be entitled to an increase in the Contract Price as a result of an Excused Delay or due to any acceleration or other impact to the performance of the Work caused by any Excused Delay (or any action directed by the Owner or Engineer with respect to the time for performance of the Work) except and only in the event of (and provided timely written notice is provided as required by this Agreement): (1) a delay that

performed for such sums and by such persons or entities as may be acceptable to Owner and Engineer.

#### 8.4.2. <u>Cash Allowances.</u> Contractor agrees that:

- 8.4.2.1 the cash allowances include the cost to Contractor (less any applicable trade discounts) of materials and equipment required by the allowances to be delivered at the Site, and all applicable taxes; and
- 8.4.2.2 Contractor's costs for unloading and handling on the Site, labor, installation, overhead, profit, and other expenses contemplated for the cash allowances have been included in the Contract Price and not in the allowances, and no demand for additional payment on account of any of the foregoing will be valid.
- 8.4.3. <u>Contingency Allowance.</u> Contractor agrees that a contingency allowance, if any, is for the sole use of Owner to cover unanticipated costs.
- 8.4.4. Prior to final payment, an appropriate Change Order will be issued as recommended by Engineer to reflect actual amounts due Contractor on account of Work covered by allowances, and the Contract Price shall be correspondingly adjusted.

#### 8.5 PROGRESS PAYMENTS

- 8.5.1. Based upon Applications for Payment submitted to the Engineer by the Contractor and recommended for payment by the Engineer, the Owner shall make progress payments, on account of the Contract Price, to the Contractor as set forth herein. Each Application for Payment shall cover the Work performed in the preceding month. Provided an Application for Payment is received by the Engineer not later than the agreed date for the given period and approved by the Engineer, the Owner shall make payment to the Contractor not later than thirty (30) days thereafter of the amounts approved in such Application for Payment, minus applicable retention and Owner set-offs as provided for in this Agreement. Applications for Payment shall indicate the percentage of completion of each portion of the Work as of the end of the period covered by the Application for Payment using the schedule of values established pursuant to Section 5.4.2.4 hereof.
- 8.5.2. Subject to the provisions of the Contract Documents, the amount of each progress payment shall be calculated by the Work completed in the preceding month less and except (i) the aggregate of previous payments made by the Owner; (ii) amounts for Work that remains uncorrected or for Work which contains defects discovered since the last Application for Payment; (iii) any amounts for which the Contractor has informed the Owner it does not intend to pay a Subcontractor, materialmen, or supplier, or any amounts which the Owner reasonably believes, upon separate information, that the Contractor does not intend to pay a Subcontractor, materialmen, or supplier; and (iv) applicable retainage.
- 8.5.3. Upon Substantial Completion of the Work, the Contractor may submit an Application for Payment for a sum sufficient to increase the total payments to the total amount of the Contract Price, less 150% of such amounts as the Engineer shall reasonably determine for Work not yet completed, including all remaining punch list items, and less other such amounts to be retained until Final Payment.
- 8.5.3. 8.5.4. Each Application for Payment shall be accompanied by an Affidavit of Partial Payment on a form included in these Contract Documents, without

costs and damages incurred by the Owner as a result of the failure of the Contractor or its Subcontractors properly to perform the Agreement, including but not limited to any failure to perform the specific requirements described in this paragraph above.

8.5.6. Reduction of Retainage. If the Board at any time after 50 percent of the Work has been completed finds that satisfactory progress is being made, it may, at its discretion, authorize any of the remaining progress payments to be made in full. If the Work is substantially complete, the Board, at its discretion, may release to the Contractor all or a portion of the retainage in excess of an amount adequate for the protection of the District.

#### 8.6 DECISIONS TO WITHHOLD CERTIFICATION

- 8.6.1. Notwithstanding anything to the contrary contained in the Contract Documents, the Owner may withhold any payment to the Contractor hereunder for the Work of the Contractor or for the Work of any Subcontractor if and for so long as such party is in material breach of any of the party's obligations hereunder for the Work of the Contractor or under a subcontract, as the case may be or otherwise is in default under any of the Contract Documents; provided, however, that any such holdback shall be limited to an amount sufficient, in the reasonable opinion of the Owner, to cure any such fault or failure of performance by the Contractor or by such Subcontractor, as the case may be, and that if such total holdback amount exceeds twenty percent (20%) of the Contract Price, Contractor may terminate this Agreement immediately.
- 8.6.2. The Owner may decide to deny or withhold payment to the extent reasonably necessary to protect the Owner, for the reasons set forth below. If the Owner decides not to make payment in the amount of the application, the Owner will so notify the Contractor. If the Contractor and Owner cannot agree on a revised amount, the Owner will make payment for the amount for which the Owner is in agreement. The Owner may decide not to make payment or, because of subsequently discovered evidence or subsequent observations, may nullify payment previously made, to such extent necessary to protect the Owner from loss because of: (1) defective Work not remedied; (2) third party claims filed or reasonable evidence indicating probable filing of such claims with respect to which the Contractor is liable to the Owner pursuant to this Agreement or applicable law (unless the Contractor provides the Owner with acceptable security or indemnity from such liability) and with respect to which the Owner, in its reasonable judgment, will not recover promptly from applicable insurance; (3) failure of the Contractor to make payments properly to Subcontractors or for labor, materials or equipment; (4) damage to the Owner or another Contractor with respect to which the Contractor, in the Owner's reasonable judgment, is liable to the Owner pursuant to this Agreement or applicable law (unless the Contractor provides the Owner with acceptable security or indemnity from such liability) and with respect to which the Owner, in its reasonable judgment, will not recover promptly from applicable insurance; (5) reasonable evidence that the Work will not be completed within the Completion Date(s) established in this Agreement and that the unpaid balance would not be adequate to cover the established liquidated damages or economic disincentive damages for the anticipated delay; or (6) failure to carry out the Work in accordance with the Contract Documents.
- 8.6.3. When the reasons for not making payment are satisfied, payment shall be made in response to the next filed Application for Payment.

remedied by Contractor at its expense. The Contractor shall comply with the applicable requirements of Owner safety programs of which Contractor receives notice.

- 11.1.2. Contractor shall develop a written safety program, including provisions for trench safety, applicable to the Site and to the Work, and enforce the safety program to the Work at all times. Further, Contractor shall comply with all applicable laws and regulations, including but not limited to, the standards and regulations promulgated by the Secretary of Labor under the Occupational Safety and Health Act of 1970 (OSHA) and any other legislation enacted for the safety and health of Contractor's employees. Contractor shall inform Owner and Engineer of the specific requirements of Contractor's safety program with which Owner's and Engineer's employees and representatives must comply while at the Site. Contractor shall have complete and sole responsibility for protecting the safety and health of its employees and subcontractors and all other persons.
- 11.1.3. Contractor shall designate a qualified and experienced safety representative at the Site whose duties and responsibilities shall be the prevention of accidents and the maintaining and supervising of safety precautions and programs.
- 11.1.4. Contractor shall notify Owner, by telephone with prompt confirmation in writing, of lost time injuries and fatalities that occur on the Site in connection with any work being performed under this Contract and shall provide Owner with reports of injuries and fatalities as Owner shall deem necessary, including, but not limited to, copies of all reports or other documents filed or provided in connection with injuries or fatalities to Surety or Contractor's insurers or the State of Texas.
- 11.1.5. No provision on this paragraph shall be interpreted as enlarging any legal duty the Owner may have to Contractor or to Contractor's agents, employees, subcontractors, or third parties, or as altering the status of Contractor as an independent contractor.
- 11.1.6. The Contractor shall include sufficient compensation in his bid for trench and project safety systems in accordance with all applicable local, state, and federal law, including, but not limited to, OSHA and all proposed OSHA rules and regulations published in the Federal Register related to trench and project safety systems if such are more stringent than rules and regulations of official record. All trench and project safety systems shall be designed by the Contractor's Registered Professional Engineer. The Contractor's Registered Professional Engineer shall be registered in the State of Texas.
- 11.1.7. The Construction Drawings, prepared by the Engineer do not extend to or include designs or systems pertaining to the safety of the Contractor or its employees, agents or representatives in the performance of the Work. The seal of the Registered Professional Engineer(s) on the BID DOCUMENTS AND SPECIFICATIONS OR CONSTRUCTION DRAWINGS or any written explanatory matter thereof, as prepared by the Engineer does not extend to any such trench or project safety systems that may be necessary in the Contractor's completion of the Work.
- 11.1.8. THE CONTRACTOR SHALL INDEMNIFY AND HOLD HARMLESS THE OWNER AND ENGINEER AND THEIR RESPECTIVE OFFICERS, DIRECTORS, EMPLOYEES, CONSULTANTS AND AGENTS FROM ANY AND ALL DAMAGES, COSTS (INCLUDING WITHOUT LIMITATIONS, LEGAL FEES, COURT COSTS, AND THE COST OF INVESTIGATION), JUDGMENTS OR CLAIMS BY ANYONE FOR PROPERTY DAMAGE, INJURY, OR DEATH TO PERSONS RESULTING FROM THE COLLAPSE OR FAILURE OF TRENCHES CONSTRUCTED UNDER THIS CONTRACT OR THE FAILURE TO PROVIDE

## HARRIS COUNTY MUD NO. 132 – CONSTRUCTION PROJECT CHECKLIST

Name of Project:
Description of Project:
Engineer's Estimate of Cost: \$
Owner's Rep: Yes No Name:
Calendar Days to Complete Project:
Mandatory Prebid: Yes No Location:
Restrictions on Working Hours:
Liquidated damages per day: Based on the following reasonably estimated losses:
Economic Disincentive per day Based on the following reasonably estimated losses:
Economic Incentives per day: \$ Maximum Total: \$
Board Approval Date: Signed By: